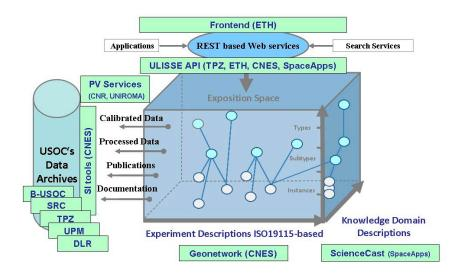
Nationaal Lucht- en Ruimtevaartlaboratorium

National Aerospace Laboratory NLR

Executive summary



Collaboration on ISS experiment data and knowledge representation



Problem area

User Support and Operation Centres (USOCs) operate experiments through numerous European experiment facilities including hosting on the ISS (International Space Station). Developments for improving experiment data preservation, valorisation and exploitation for a broad range of disciplines are needed.

Description of work

A set of representative datasets and services for demonstration and exploitation have been demonstrated. A metadata standard has been defined to capture the information on experiments and their datasets. Topic Maps technology is used to represent knowledge about experiments accessable via a ScienceCast collaboration tool. For distributed dataset access a dedicated tool was developed. Other tools relate to planning and validation, presentation, data organisation, data access, data integration and distribution.

Results and conclusions

The project experience in knowledge representation and progress is addressed in support of improving preservation and valorisation of space data, representing intellectual ownership and data dissemination policies, stimulating data reuse and collaboration. Report no. NLR-TP-2012-347

Author(s)

E.A. Kuijpers L. Carotenuto J.C. Malapert D. Markov-Vetter I. Melatti I. Orlandini R. Pinchuk

Report classification

UNCLASSIFIED

Date

October 2012

Knowledge area(s)

Space Applications Space infrastructure

Descriptor(s)

USOC ULISSE ISS experiments

Applicability

The development of a ULISSE demonstrator through a distributed infrastructure and several tools and applications will allow to actually operate and valorise a first set of experiments and scientific data from various disciplines and under several USOCs' responsibilities.

Nationaal Lucht- en Ruimtevaartlaboratorium, National Aerospace Laboratory NLR

NLR

NLR-TP-2012-347

Collaboration on ISS experiment data and knowledge representation

E.A. Kuijpers, L. Carotenuto¹, J.C. Malapert², D. Markov-Vetter³, I. Melatti⁴, I. Orlandini⁵ and R. Pinchuk⁶

- ¹ Telespazio
- ² CNES
- ³ DLR
- ⁴ UniRoma
- ⁵ ISTC-CNR
- ⁶ Space Applications Services

This report is based on a presentation held at the IAC 2012, Naples, October 1-5, 2012.

The contents of this report may be cited on condition that full credit is given to NLR and the authors.

Customer	European Commission
Contract number	EU Grant 218815
Owner	NLR + partner(s)
Division NLR	Aerospace Systems and Applications
Distribution	Unlimited
Classification of title	Unclassified
	October 2012

Approved by:

Author	Reviewer	Managing department
EK/	FD/	ABER
Date: 31-10-2012	Date: 31-10-2012	Date: 31/10/12



Summary

The USOCs (User Support and Operation Centres) are a network of collaborating centres. They have been established in various EU countries with the support of national space agencies and are engaged by the European Space Agency (ESA) to conduct the operations for European scientific experiments on board the International Space Station. The USOCs Knowledge Integration and dissemination for Space Science Experimentation (ULISSE) project developed a platform and tools for improving preservation, valorisation and exploitation of experiment data.

The platform integrates tools which are based on a number of formalisms to represent knowledge to be maintained and preserved. Dedicated tools for authoring metadata and knowledge about datasets have been developed to enforce a standard. Knowledge about internal data formats guided a data valorisation framework based on experiment data integration. A timeline based representation to model possible temporal evolutions of scientific payload components as well as to support the automatic definition of on-board activity schedules for performing the associated scientific experiments. Immersive visualization techniques enable intuitive exploration of knowledge about data for better understanding the context. Virtual Reality and Augmented Reality design issues for ordinary end-users were analysed.

The project experience in knowledge representation and progress is addressed in support of improving preservation and valorisation of space data, representing intellectual ownership and data dissemination policies, stimulating data reuse and collaboration.



Contents

1.	Introdu	ction	9
2.	Backgro	ound ULISSE environment	9
	2.1	Objectives	9
	2.2	ULISSE project overview	9
	2.3	Knowledge representation issues	10
	2.4	Collaboration issues	11
3.	Represe	Representing Distributed Datasets	
	3.1	Overview	11
	3.2	SITools Architecture approach	12
	3.3	SITools performance	15
	3.4	Integration with metadata about datasets	15
4.	Represe	enting contents	16
	4.1	Analysis	16
	4.2	Metadata relationships with topic maps	16
	4.3	Implementation	17
5.	Represe	enting planning features	18
	5.1	Timeline Representation Framework	18
	5.2	Timeline Based Planning	18
	5.3	Solving Fluid Science Laboratory cases	20
	5.4	Modelling and validating Operational Procedures	21
6.	Represe	enting internal data structure	22
	6.1	Approaches	22
	6.2	Data integration	23
7.	Represe	enting 3D relationships	25
8.	Platform	n integration	28
	8.1	Platform overview	28
	8.2	Physical view	29
	8.3	Front end integration	30



9. Experiences and discussions	32
10. Conclusions	34
Acknowledgements	35
References	35
Appendix A IAC presentation	37



Abbreviations

AJAX	Asynchronous JavaScript And XML	
API	Application Programming Interface	
AR	Augmented Reality	
BEST	Beyond EAST	
CCSDS	Consultative Committee for Space Data Systems	
CD-MCS	Columbus Distributed Monitoring and Control System	
CGS	Columbus Ground Software	
CMS	Content Management System	
Col-CC	Columbus Control Centre	
CSV	Comma Separated Values	
DB	DataBase	
DDL	Domain Defintion Language	
DEDSL	Data Entity Dictionary Specification Language	
EAST	Enhanced Ada SubseT	
EDR	European Drawer Rack	
EEA	Erasmus Experiment Archive	
ELGRA	European Low Gravity Research Association	
EMPI	Emulsions and on Phase Inversions	
ESA	European Space Agency	
ESTA	Earliest Start Time Algorithm	
EXTJS	JavaScript application framework for building interactive web applications	
EU	European Union	
EuTEF	European Technology Exposure Facility	
FASES	Fundamental and Applied Studies in Emulsion Stability	
FP7	Seventh Framework Programme	
FPD	First Public Demonstrator	
FSL	Fluid Science Laboratory	
FVS	Formal Verification Service	
GUI	Graphical User Interface	
GWT	Google Web Toolkit	
HTML	HyperText Markup Language	
HTTP	HyperText Transfer Protocol	
IAC	International Astronautical Congress	
IAF	International Astronautical Federation	
IEC	International Electrotechnical Commission	
IEEE	Institute of Electrical and Electronics Engineers	

NLR-TP-2012-347



ISO	International Organization for Standardization
ISS	International Space Station
JSON	JavaScript Object Notation
KB	Knowledge Base
LGPL	Lesser General Public License
LINDO	Large scale distributed INDexation of multimedia Objects
MVC	Model View Controller
OAIS	Open Archival Information System
PDL	Problem Definition Language
PET	Packet Evaluation Tool
P2VS	Planning to Verification Translation Service
PSS	Planning and Scheduling Service
ProcVS	Procedure Validation and Verification Service
PVL	Parameter Value Language
PVS	Planning and Validation Service
PVT	Planning and Validation Tool
RCPSP	Resource Constrained Project Scheduling Problem
REST	Representational State Transfer
RIA	Rich Internet Application
SI-Tool	Framework, to give access to data and services (Système d'Information tools)
SLURM	Simple Linux Utility for Resource Management
SRC-PAS	Space Research Centre Polish Academy of Sciences
TCL	Tool Command Language
TRF	Timeline Representation Framework
UHB	User Home Base
ULISSE	USOCs knowLedge Integration and dissemination for Space Science
	Experimentation
URI	Uniform Resource Identifier
URL	Uniform Resource Locator
USOC	User Support and Operation Centre
ViRLoc	VR Locator tool
VPN	Virtual Private Network
VR	Virtual Reality
WAN	Wide Area Network
XML	Extensible Markup Language
XSLT	Extensible Stylesheet Language Transformations
YAMCS	Yet Another Monitor and Control System



This page is intentionally left blank.



1. Introduction

In support of improving ISS data experiment utilisation an environment has been created to support distributed access and representation of experiment data sets. This was triggered by the need to improve utilisation of ISS experiment data while addressing the following issues:

- Re-utilisation of data for further deepening of scientific analysis;
- Cross-fertilisation between different scientific areas;
- Generation of spin-off for terrestrial and/or space applications;
- Improving information utilisation

The environment was created in an EU FP7 framework project called ULISSE (USOCs Knowledge Integration and dissemination for Space Science Experimentation).

In this paper, progress and further work is reported. First background of the ULISSE project is described followed up with a discussion of knowledge representation needed for various issues. The integration and experiences conclude the paper.

2. Background ULISSE environment

2.1 Objectives

The following objectives guided the development of the ULISSE environment [1]:

- improving utilisation of space experiment data
- improving preservation of space data
- improving valorisation of research in space
- representing intellectual ownership and data dissemination policies
- stimulating data reuse and collaboration
- developing a demonstrator environment

2.2 ULISSE project overview

The ULISSE consortium is co-ordinated by Telespazio S.p.A. and involves participation of Telespazio SSA (formerly MARS Center S.r.l.), UniRoma and National Research Council of Italy (CNR-ISTC) (Italy), B-USOC, and Space Applications Services(Belgium), MEDES-IMPS and CADMOS-CNES (France), DAMEC (Denmark), the National Aerospace Laboratory NLR (involved in Erasmus USOC, the Netherlands), MUSC-DLR and WERUM(Germany), ETH



Zurich(Swiss), N-USOC (Norway), SRC PAS(Poland), UPM(Spain) and ELGRA (European Low Gravity Research Association).

As part of the project a distributed infrastructure has been developed: data repositories and tools for data preservation and exploitation have been developed and integrated through the middleware for the provision of services to the users. The middleware was designed to ensure a continuous enlargement of the ULISSE network by providing the means to integrate any further node that would become available in the future, providing additional data and/or tools.

On this basis, a network architecture for connecting the different ULISSE services has been defined, being compliant with the security requirements of each node and avoiding any overlap with the operative infrastructure of the USOCs. Services were defined towards different typologies of users, mainly in the framework of scientific community, but taking into account also space industries, space agencies, decision-makers, educational bodies and general public.

The project includes specific dissemination activities: scientific as well as general publications for a broader audience, public events and educational activities on space research. In this way the project intended to increase the involvement of specialized communities and the awareness of general public. In this context, a number of dissemination actions, as congress presentations, publications, presentations at press/special events, have been realized over a three year period. The 3 years of the project resulted in around 40 publications and one book [2].

2.3 Knowledge representation issues

As a first step, an inventory was made of data from previous space experiments on ISS as well as data from other space platforms, like sounding rockets, Foton capsule, Space Shuttle, etc. based on the ULISSE consortium experiment datasets and experiences.

The inventory has showed a broad range of formats and distributed datasets in many disciplines requiring a standardized representation. The development of a metadata standard was necessary needed in order to represent the datasets in a uniform way. The datasets coming from space experimentation are typically multi-disciplinary and include both scientific and technical knowledge which need to be represented. The use of Topic Maps (ISO/IEC 13250:2003) as a basic technology to represent this type of knowledge has been elaborated.

For the datasets different internal data structure are used. To enable combination of datasets, the data format with corresponding access tools needs to be represented.



The experiments need to be planned and scheduled. This requires knowledge about the facility and the local and remote operations.

The experiment data are generated with various three dimensional and time relationships. Augmented Reality and Virtual Reality techniques for 3-D model visualisation represent knowledge about the relationships.

2.4 Collaboration issues

The datasets are distributed over many locations. The USOCs have a responsibility in ensuring the availability for many years of raw data produced by the respective experiments. Partially intermediate processing results may be stored. In addition science and engineering groups have dedicated archives containing subsets of data relevant for future use.

Normally, all documents needed for data processing are collected at USOCs, which have then the expertise to create metadata and semantic information.

Next to the technical access of archives there is a need to have organisational aspects in place related to security and intellectual property rights. The collaboration requires a trade-off between centralized and distributed archiving for data and for metadata.

3. Representing Distributed Datasets

3.1 Overview

To be able to have access to distributed datasets a dedicated toolset was needed for representation. The data sources can be located at USOCs and other dedicated centres. This resulted in the SITools2 software package[3], an open source framework developed by CNES with AKKA technology as subcontractor. A part of this development has been funded by ULISSE project. The purpose of this framework is dual.

The first aim was to setup easily an archival system based on the Open Archival Information System standard (OAIS). The OAIS model is an international ISO standard (ISO 14721:2003) that has been adopted for guiding the long-term preservation of digital data and documents. The OAIS model was developed by the Consultative Committee for Space Data Systems (CCSDS) in 2002, and was adopted as an ISO standard in 2003. The OAIS model is simply a set of standardized guidelines that breaks down an archive into six functional entities to preserve digital data in a long term:

- Ingest;
- Archival storage;
- Data management;



- Administration;
- Preservation planning;
- Access.

In addition to these six entities, OAIS model defines the concept of information as a combination of data and representation information. The data is the digital data to preserve and the representation information being information that allows for the full interpretation of the data into meaningful information.

The second aim was to federate the development in scientific laboratories. In this perspective, the framework has been designed to be extensible so that developers in scientific laboratories register their own services in the SITools2's API.

3.2 SITools Architecture approach

SITools2 is a client-server architecture based on REST (Representational State Transfer) architecture. RESTlet has been chosen as a REST framework as a result of CNES study in the end of 2009. The main reasons of this choice were the capabilities of this framework in terms of features and extensions on the server side. The server, based on RESTlet, is composed of two APIs: one handling the administration capabilities of the system and another one handling the interaction with the users. At this level, a software client can interact with the system to discover data.

This style of architecture has been chosen for the following features: an API independent of specific technologies, Uniform Resource Identifier (URI) that identifies a data as well as an unique location over the network. As a consequence, URI can be used for cache and data preservation access mechanism, a set of associated data representations (e.g. XML, JSON, HTML) for each URI allowing to adapt the server's response according to the client needs, a simple way to secure the resources.

The chosen client to interact with the server is a RIA (Rich Internet Application) client based on AJAX (Asynchronous JavaScript And XML) technology. AJAX offers a better interaction with the user because it is able to run asynchronous tasks. This means that one part of the web page can be used by a user whereas another part is loading some graphical components. EXT-JS is a JavaScript framework which has been selected as the RIA API. The main reasons of this choice were based on the quality and availability of graphical components as well as the inheritance capability of these graphical components. These features allow customization of graphical components by developers. The following picture shows the two web clients (administration web page and user web page) calling the REST APIs. The main business capabilities of SITools2 are presented in the red squares.



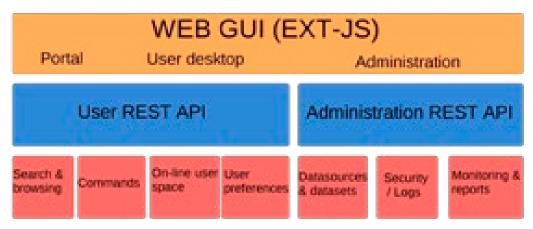


Fig. 3-1. Web-clients calling the REST API.

SITools2 can be viewed as a set of layers that is composed of a web client layer, a component server layer, a resource & representation layer and a business & storage layer. Each layer is described as below:

- Web client layer: This layer contains several client applications including the portal, user desktops and the administration panel. These applications are based on both Sencha JavaScript framework ExtJS and a MVC (Model View Controller) pattern. The "model" role from the MVC pattern is represented by EXTJS Store classes. The "View" role consists in a set of graphical classes (form, panel, grid ...) brought together in the same web page. The "controller" role is done by both classes and methods in charge of event users and the exchange with the server. The "view" role is considered to be provided by the EXT-JS component.
- Component server layer: In the current version, SITools2 is composed of only one server integrating the administration services and the use of datasets. In a next version, the objective will be to distribute the different data server to ensure a better scalability.
- Server Application layer: This layer includes the high level functional components corresponding to the main functionalities of the system. Other optional applications can be added by a plug-in mechanism. We also consider that Applications are non-volatile objects that own necessary information to process the request by the resources. Therefore, an application must own both a data model in cache and a reference to the objects coming from inferior layers of the persistence.
- Resource & representation layer: This layer includes the responsible classes for the processing of each request. In other words, it consists in the decoding of the provided representation from the body of the request, the invocation of a job and the restitution of the best representation in the response body.



• Business and storage layer: This layer is responsible for either the restitution or the modification of the objects from the application; exposition of an elementary dataset is an application for which a security strategy can be applied.

In this OAIS model, SITools2 implements the following functions:SITools implements:

- Access, including interfaces with the archival storage and data management entities.
- Administration, including a part of system configuration, active requests functions and customer service.
- For functions not available in SITools2, it is possible to add them via application plug-in development. SITools2 has been designed to handle large datasetswhich includes:
- Streaming and pagination of the response at the server side. The limitation is due to the database Server
- Multi-threading management. On a REST application, an application is instantiated only
 once when the server starts up. A REST resource is instantiated each time that the
 resource is called. Next, the resources are attached to the application by a router.
 RESTlet, the REST framework that SITools is using, allows a certain number of
 concurrent threads. This number is the limit of simultaneous calls for one application
 and it can be configured to prevent simultaneous access for large queries
- JSON as Exchange format. JSON has been chosen because this format is a structural format and less verbose than XML format. As consequent, the time to transfer the message from the server to the client is faster in JSON than in XML format.



An State	ScienceCast	🔀 📋 (Geen titel)		
GeoNetwork	File Edit Window Ulisse H	lelp	ScienceCAS	ulisse
36-14		•		Quick find :
Ulisse Space	Types –	+ \$ Instances -	+ Occurrences	
Home Administration Contact us Links About Help	Name	Nome	Topic Occur	rence Type Occurrence *
FIND INTERACTIVE HAPS, GIS DATASETS, SATELLITE IMAGERY AND RELATED APPLICATIONS	- Topic Hierarchy	AGEING (Dataset 1)		
what?		ALI Dataset 2	=	
Where?	Experiment Data	APIS videos (Dataset 1)	Associations	
This Template for CACMOS Experiment	- Dataset	CARDIOCOG2_ASTRONAUT1 IN-FLIGH	Association	Roles
Date type Publication: Date identifies when the resource was issued Presentation form Digital man: Man convenented in caster or vector form	- File	CARDIOCOG2_ASTRONAUT1 PRE-FLIG	Contains	Dataset Experiment
Abstract This is the abstract of the experiment	😥 🦲 Parameter	CARDIOCOG2_ASTRONAUT1 PRE-FLIG	Dataset	Experiment
Case Mar Views - Point of centact	Subdataset	Controlled acceleration images and data	1	
Role Resource provider: Party that supplies the resource	E- Facility	CORONAS POWER SPECTRUM (Dataset		
- Any - Descriptive keywords (theme). Descriptive keywords World (slace).	😨 🔚 Geographic Location	DS (Detaset 1)		
Access constraints Copyright: Exclusive right to the publication, production, or sale of the rights to a Herary, dramatic, musica	L or 🕑 🕞 Keyword	E-field (Dataset 1)	Furnace thermocouple readings (Subdataset	
Reset: Advanced 30ptions antidic work, or to the use of a commercial print or label, granted by law for a specified period of time to an composer, actor, distributor	Hateriel	EuTEF temperature data (Dataset 1)	Setup #2: Calibrated data for Parabola07_2000	
CATEGORIES Association type Crass reference: Reference from one dataset to another Biotechnology Initiative type Nassian: Specific operation of a data collection system	- Measurement	EuTEF temperature data (Dataset 1)	R10P1_higres_images (Subdataset 13)	Crystalization of (PPG)10 🧭 😳 🤤
Ecobiology Language English Character ant UTPB: 8-bit variable size UCS Transfer Format, based on 150/IEC 10646	Person	Experiment Dataset (Dataset 1)	 measures 	Dataset,Setting
Fluid sciences Character set UTF8: 8-bit variable size UCS Transfer Format, based on ISO/IEC 1046 Topic sategory Health:	Phenomenon	Evaluation Detect for Setur #1 (Detec		1
Space Medecine Extent	✓ Console			
RECENT CHANGES COORSS 2dentifier d6e425a2043886			Answers Time Filter	
* Template for ULISSE * Template for CADMOR Experiment	> who performs liquid bridge	experiments?		
3 OASI5 Hodelice	😻 SITOOLS WEB ADMIN - Mozill	la Firefox 🧐		
Elle Edit Sheck Senorate Import Voiw Icols Help	Eile Edit View History Bookman	ks Tools Help		
	🔺 💩 • 🕝 🙆 🔶 🧿 🕅	ttp://localhost.8182/sitools/client-admin/	SITOOLS	· · ·
	Baldest Made Bases CUCC -	Colling Classed St start Landings	Google O NOS Teletekst 101 CNN.com - Br	
C CRESTPOINCULATION		Getting started Micatest Headlines -	Google ONOS Teletekst ToT Children Bi	eaking
1 WELLINGER	SITOOLS WEB ADMIN			
THE FROM 70	COES SITOOLS ADMIN			Welco
PREAMOLE	Menu (K) Main			
1 PREMIE THE	User Management Elimeters			
MIND_DEP_EMOM WOND_EMOM_RECORD TIME TYPE COSDS_TIME CAYS	E Uses	Storages		
Netral bos	gill Groups Roles	Create ZEdit Delote & Auth	nizations 🍸 Custom Filter 🗼 Enable 📕 Disable	
I NOCK NUMBER THE	SUser spaces	Name Description	Local Path Public Uil	Deeply Accessible Listing
- 1 DAYS_TIPE ASCI_TIME - 1 MILLIBECONDS_TYPE AUGULTIME_TYPE	Orders	position test	file.///home/esm/EuTEF_position_data/two_ho /test/	0 0
-14 TINE_FROM_70_TYPE -14 A_DENSITY EATA	Security Management P Applications	directory test directory	file:///home/esm/EuTEF_position_data	V V
- La A_TEMPERATURE	Authorizations			

Fig. 3-2. Tool clients for handling metadata, distributed datasets and knowledge representation.

3.3 SITools performance

SITools has been demonstrated for integration of all ULISSE datasets in several demonstrations. Various tests have been performed in the astronomical field on large datasets. The tested dataset was an astronomical catalogue of celestial objects that contained about one million of rows and sixty parameters for each record. The results show interactive behaviour while the user is searching and visualizing this dataset.

3.4 Integration with metadata about datasets

For the metadata describing the location of files, origin, timing information and points of contact a dedicated meta-language was developed. Using the GeoNetwork framework a template was enforced for each dataset. All metadata information describing both the background of the data and its access URL is stored in a centralized database, while the data access capability is provided by SITools2. All formal properties can be edited and remotely accessed via web clients (Figs 3-2), see also following sections.



4. Representing contents

4.1 Analysis

Topic Maps technology was used to develop the knowledge representation. Topic Maps are a standardized technology (ISO/IEC 13250) for representing knowledge. It lets us represent the meaning of the data that is stored by including semantics together with the knowledge itself. Having both the technical and scientific information of the experiments in a semantically rich structure like topic maps allows for the creation of smarter applications. This standard of description will support the description of complementary knowledge associated to the experiment and datasets as to the scientific topic from the scientific point of view. The generation of the concerned information could be more dynamic.

In Topic Maps, every subject of a knowledge domain is represented as a topic. Every topic may have a type (which is a topic itself), any number of names and any number of occurrences. An occurrence can be seen as a property of a topic, for instance, a person topic might have a phone number occurrence. Topics can be linked together with associations and each topic that plays a part in an association will be assigned a role. Furthermore, there is the concept of scope. Scopes can be assigned to names, occurrences and associations, and they indicate when the item should or should not be taken into account when interpreting the topic map. Finally, a topic is identified through a set of identifiers (not through its names!) which allow automatic merging of different topic maps. Workshops dedicated to each scientific discipline have been held for gathering relevant information from scientists and space engineers. During these workshops, Topic Maps ontologies were created for the scientific disciplines that were analysed and for space science experimentation in general. All topics maps are available on their own and merged together from a centralized knowledge base that is integrated in the platform to support navigation, data browsing and searching in the ULISSE platform.

4.2 Metadata relationships with topic maps

Metadata entered via the GeoNetwork tool is of a more technical nature representing standardized information about datasets (people involved, files produced, etc.) and misses scientific information and explicit relationships between the concepts it describes. Topic Maps are used to bridge this gap. Thus two standards are planned to be used in ULISSE as presented previously and two sets of metadata generated and managed. Both verify the XML syntax. It appears necessary to constraint both definitions to keep consistency and information sustainability of the descriptions for a given experiment.

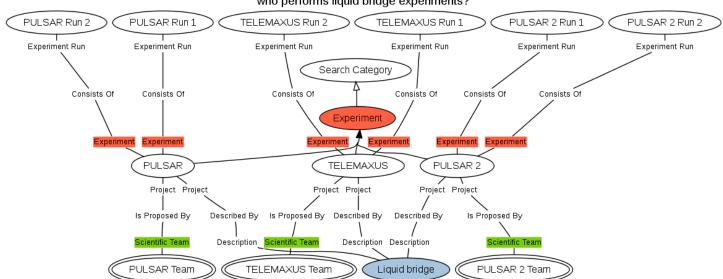


The implementation in ULISSE is based on the identification of the metadata base as the reference base for description by custodian, only source to update if necessary. This base will then be ingested to the Topic Maps Knowledge base, available through ScienceCast, but these concerned "topics" (or information) will there be locked against modification. Besides this initial set complimentary information will be inserted representing additional knowledge.

4.3 Implementation

ScienceCast is a stand-alone, web-based system developed to facilitate sharing, browsing and editing scientific research data. The system is a data browser and editor integrated with a natural language question answering component developed within the LINDO project, to allow users to query data in a natural way. The system front-end is implemented using SmartGWT^{*}, a Google Web Toolkit[†] (GWT) frame- work with an extensive widget library that offers data-bound components for easier data access, available under the LGPL licence[‡]. The client communicates with a java back-end through HTTP-requests using JSON[§].

[§] HTTP://www.JSON.org



who performs liquid bridge experiments?

ScienceCast is a client-server application where the client is built using a modified version of the *Model-View-Presenter* pattern using an event system for inter-component communication and

HTTP://code.google.com/p/smartGWT/

HTTP://code.google.com/webtoolkit/

[‡] <u>HTTP://www.gnu.org/licenses/LGPL.html</u>

Fig. 4-1. ScienceCast output to an exemplary natural language question.



management. The server is built on stateless utility classes. The server functionality is reached through one single service point that then routs the calls to the correct utility. User state is stored in session objects that in turn carry a TopicMapsAccess object through which the topic map data store is accessed. A dedicated REST based interface has been developed for integration[4] similar to other ULISSE tools.

As shown in fig. 4-1, the implementation allows handling natural language queries and generates output in a structured graphical way.

5. Representing planning features

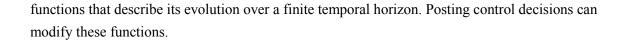
5.1 Timeline Representation Framework

Design and implementation of advanced Planning and Scheduling software for space applications is an activity involving a certain amount of developing effort and risk, i.e., the software may fail to meet operational requirements (performance), and/or may fail to capture all the essential aspects of the problem (modelling). A software platform, called Timeline Representation Framework, TRF, for supporting planning and scheduling space applications design has been the developed [5, 6, 7] The aim of the framework is to provide help to developers to cope with both software deployment efforts and modelling risks. In fact, meeting operational requirements in challenging space domains often entails coping with conflicting issues. For instance, the need to employ highly efficient software modules may often lead to choose ad-hoc solutions, and this inevitably conflicts with the need of reducing modelling mistakes, which is best tackled by involving users as much as possible in all the steps of software development. The TRF simplifies the developing effort by providing a library of basic planning and scheduling domain independent solvers, and strengthens the interaction among the specific solvers implemented on top of the framework by providing a uniform representation of the solution database and defining a common inter-module cooperation and coordination interface. Modelling risks are reduced as the framework standardizes and simplifies the process of application deployment fostering a rapid prototyping cycle, which directly helps users to take into account their own feedback during application design.

5.2 Timeline Based Planning

TRF software infrastructure follows an approach to problem solving based on timelines. In this approach the world relevant addressed problem is modelled in terms of a set of temporal





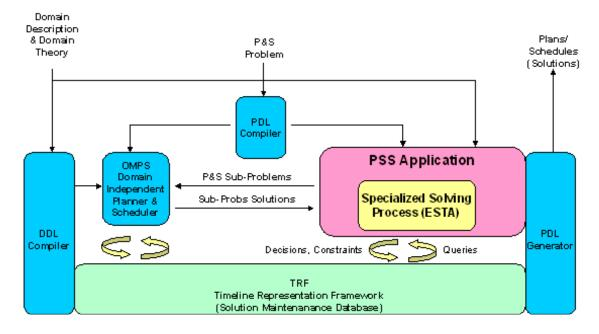


Fig. 5-1. Planning and Scheduling Service (PSS).

Additionally, a domain theory specifies legal patterns of control decisions (i.e., combination of things that necessarily have to be done in a coordinated way to change the evolutions), and the task of the solver is to find a legal sequence of control decisions that brings the entities into a final configuration that verifies both the domain theory and a determined set of desired conditions called goals.

The Timeline-based approach is inspired by classical Control Theory, in which the problem is modelled by identifying a set of relevant features whose temporal evolutions need to be controlled to obtain a desired behaviour. In the TRF such relevant features are described though components, the primitive entities for knowledge modelling. They may represent logical or physical subsystems whose properties may vary in time; therefore, control decisions can be taken on components to define their evolution. The current TRF release provides families of components which enable diversified modelling power. For the current purposes we assume that problems are modelled using components known as multi-valued state variables and renewable resources like those commonly used in constraint-based scheduling.



The TRF provides also a domain definition language (DDL) to specify both the components and the relevant physical constraints that influence their possible temporal evolutions (e.g., possible state transitions over time of a component, synchronization/coordination constraints among different components, maximum capacity of resources, etc.), as well as a Problem Definition Language (PDL) to specify problems as set of temporal landmarks for the temporal functions.

5.3 Solving Fluid Science Laboratory cases

Timeline-based modelling has been exercised for the Fluid Science Laboratory (FSL) in the Columbus laboratory[8]. In Fig. 5-1 different solvers are defined on top of the TRF and shows also how they can exchange information to contribute to a set of external services. The Planning and Scheduling Service (PSS) application exploits the following solvers: (1) the OMPS (Open Multi-Component Planner and Scheduler Domain Independent Planner to solve specific planning sub problems (endowed with basic scheduling capabilities), and (2) an ESTA (Earliest Start Time Algorithm) domain independent scheduler as a specialized solver for multicapacity RCPSP-max sub problems. Both solvers, as any solver belonging to a TRF-based application, generally proceeds by interacting with the TRF solution maintenance database through posting queries and adding/removing constraints to/from the database.

The depicted connections among all modules are worth some comments, as they show how the architecture allows using the involved solvers independently from one another or in any combination (for example by means of the exchange of sub problems as underscored in Fig. 5-1). The user has available (a) a domain description language (DDL) for defining and then revising a domain theory, and (b) a problem description language (PDL) for describing the current request to the solver given a domain description. It is also worth saying that a problem solution can be extracted from the temporal database in terms of the same PDL language to enable further uses.

Given the general structure of the PSS, when a FSL timeline-based model (DDL file) is developed and a set of goals described in terms of a set of experiments to be performed on the FSL associated to a description of resources availability during the interesting operative period (PDL file) are given, the PSS is able to produce a temporally flexible sequence of activities whose execution guarantees (i) the correct achievement of all the experiments provided as goals, (ii) the respect of all the given temporal and resource constraints. Moreover, the PSS is also able to promptly produce alternative schedules in the face of a number of modifications to the original resources availability.

Specifically, the PSS solving process proceeds as follows:

• OMPS produces a sub-problem solution as a set of activities that are to be performed in order to guarantee the correct execution of all the requested scientific runs;



- The ESTA scheduler manages the activity plan taking into account all the given facility and operative constraints and, if original resources availability is modified, takes care of rescheduling all the activities;
- When the ESTA scheduler is not able to produce a new feasible schedule, i.e., the new resources availability do not allow to retain the original activity plan, a new P&S sub problems is generated and OMPS is requested to produce a new activity plan. Then, the rescheduling and planning tasks are iteratively repeated until a final activity plan is produced.

5.4 Modelling and validating Operational Procedures

In this section we describe the Procedure Validation and Verification Tool (ProcVT) developed in ULISSE. The aim of ProcVT is to validate and verify on-board operational procedures. A USOC will use ProcVT to: i) model an Operational Procedure (OP), ii) model the Physical Environment (PE) the OP interacts with, iii) model the possible disturbances for the PE, iv) specify the property P to be verified and v) ask ProcVT whether the uploaded system (OP+PE+disturbances) is correct w.r.t. P or not (see Fig. 5-2).

The verification performed by ProcVT is carried out via Model Checking techniques. Thus ProcVT takes a system description including the OP, the PE and the disturbances models, and verifies if the property P is satisfied by invoking a Model Checker (see Fig. 5-2). This enables formal verification of OPs, thus improving OPs quality assurance. I The FVS service is used for this purpose, hence OP, PE, disturbances and P must be described using the CMurphi input language. This allows to successfully model the closed loop system we consider (i.e. PE + OP), which both possibly involves many complex arithmetical operations and may be nonlinear, thus ruling out symbolic approaches as those used in symbolic model checkers for hybrid systems (e.g. HyTech, UPPAAL and PhaVer).



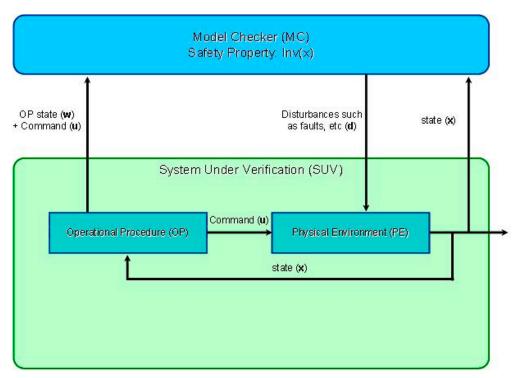


Fig. 5-2. Closed loop Model checking.

The feasibility of the approach has been assessed by verifying the correctness (i.e., termination within a given elapsed time) of a meaningful real-world TCL script as our OP, driving the EMPI experiment inside the FASES set of experiments. The EMPI experiments study the links between the physical chemistry of the droplets interface, by providing the droplet size distribution with the calibration curve and thermograms. Focus was ona meaningful part of the script driving EMPI, namely the one which takes care of experiment samples thermostatization. By using ProcVT, it was possible show in 6 seconds that if the heating/cooling rate of thermostatisation is disturbed up to 4 times per experiment execution by an offset of 0.5 Celsius/minutes, then the experiment will not terminate within the given elapsed time, whilst it will terminate if the disturbance offset is 0.4 Celsius/minutes.

6. Representing internal data structure

6.1 Approaches

Three approaches were considered at the start of the project. The first approach was to use a generic toolset called BEST [9]. This system is an open source software developed by CNES that allows to describe the internal data structure of binary data files.



The second approach is to reuse existing databases and libraries. In view of the long duration prospect to using ISS data and CCSDS based data formats are of major interest. The YaMCS library [10] developed by Space Application Services is being used to have a generic format description compatible with Columbus ISS data available for ULISSE. During the project it has been decided by Space Application Services to make YaMCS available as open source which was an additional stimulus for integration as the package also includes interfaces to the standardized experiment data archives used at USOCs.

A third approach was selected during the project for compatibility reasons with other USOCs. The PET (Packet Evaluation Tool) format is a general purpose format based on a header in front of a comma separated value (CSV) format description of the data. This format is considered a suitable common format for exchange of data between USOCs and various partners. The analysis performed by N-USOC in ULISSE showed that TReK(Telescience Resource Kit) used for American ISS payloads could be integrated.

6.2 Data integration

The Experiment Dataintegration tool is being demonstrated and tested with EDR and EuTEF commissioning data. To integrate with Columbus/ISS system data will also be considered.

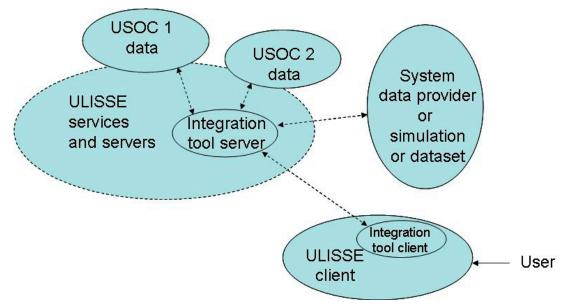


Fig. 6-1. Data integration scenario.

The following summarize the scenario and requirements implemented (Fig. 6.1):

- Selecting facility: The user selects at least two experiment facilities which may be identical.
- Select instrument: The user selects an instrument that belongs to the facility.



- Select time frame: The user selects a time frame for the selected instrument / facility data
- Select parameters: The user selects parameters that belongs to the selected instrument / facility. Via a drag and drop the users can select parameters and apply basic functions in a spreadsheet.
- Run spreadsheet: The user starts the spreadsheet function for manipulating datasets for data integration.
- Get and store USOC data: The purpose of this use case is to store processed data and data extracted in a local file system available to the user possibly using metadata.
- Installation of integration service: Installation and update of the data experiment integration tool should require a registration activity (war-file).

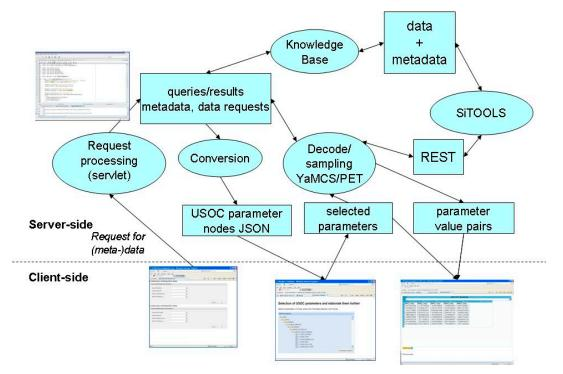


Fig. 6-2. Integration with KB and YaMCS.

The flow of activities in the proposed data integration concept is shown in Fig. 6-2. The initial parameters for the user to start data integration are extracted from meta-data. The parameters are extracted and provide the actual data to the experiment data processing. The actual data are processed within the spreadsheet.






Fig. 6-3. Protyping 3-D user interfaces.

The case study based on EuTEF data has been extended to include simulation and data visualisation using 3-D models by integration of OpenSceneGraph (See Fig. 6-3).

7. Representing 3D relationships

For interactive visualization of 3D related ULISSE data, technologies like Virtual Reality (VR) and Augmented Reality (AR) has been explored [11]. The ViRLoc (Virtual Reality Locator) tool was implemented that combines multiple VR and AR features. Because of the complex rendering process of 3D content and the processing and evaluation of real time video data, ViRLoc is provided as standalone client at user's end device. The client tool is available by downloading an installer from the ULISSE platform. ULISSE related data and information are obtained by integrated requests to the ULISSE RESTful webservice.

The ViRLoc tool provides three main features: ISS positioning viewer, 3D model viewer and Augmented Reality viewer. The general interface of ViRLoc is divided in four sections: main menu bar, 3D/AR scene viewer, viewer menu, and the main buttons section.

ISS position viewer

The ISS Positioning Viewer supports the loading, visualization and animation of ISS positions at a certain time range. The viewer provides a full interactive 3D scene. By using a virtual 3D globe, referenced to a geocentric coordinate system, the corresponding ISS orbits are created and



displayed. Each read ISS position is marked with a green sphere and the orbits are green paths. At the first path position a 3D model of the ISS is placed. Via controllers the animation can start, stop, pause, forward, and rewind. Stop means the animation will set to reset state (i.e, the ISS model is located at first path position). If the ISS intersects a read position a label is appeared that shows the current latitude and longitude. Additional features, like 'show orbits'or 'show label', allow the display and none-display of the generated green paths and the ISS label. The viewing perspective of the globe scene can be changed via three different modes: top-down, ISS view and free view. The top-down mode (by default) provides a virtual camera view that is always looking at ISS parallel from orbit. By using the ISS view, the virtual camera is located behind the ISS model and always looking at it. By using free view the virtual camera is not docked at the model and the scene can manipulate freely.



Fig. 7-1. The ISS Positioning viewer of ViRLoc after loading ISS positions with the top-down camera view.

When a position file is loaded, the corresponding performed ISS experiments are loaded and as link in the menu displayed (see Fig. 3). After clicking on the link a separate window appears and shows the detailed information about the experiment selected and linked in the menu to obtain detailed experiment information.



The initial state of the ISS Positioning Viewer shows the virtual 3D globe and by moving the mouse over the globe, the corresponding latitude and longitude are displayed at the mouse position. After loading ISS positions, the time, the latitude, the longitude and the number of performed experiment are shown in the scene. While the ISS scene is animated, the information about the time, latitude and longitude are also animated.

Model viewer

The 3D Model Viewer is a generic viewer to load and explore 3D models within a 3D space. The viewer can load different formats, like osg, vrml, wrl, lwo, lws, 3ds, dae, etc. A loaded 3D model can be explored by rotation and zooming in and out via the mouse controller. By using certain shortcuts the model appearance can be changed. There are three different states: the normal state (original texture by default or the transparency state (decreasing and increasing the alpha value) or the wireframe state (the model will be only shown with wire frame). Also the complete scene data are available, such as frame rate and the properties of the loaded model. The viewer also supports interactive models. That means the models geometry is mapped to its semantic meaning. The ViRLoc Demonstrator enables an interactive 3D model of the Biolab facility. If the Biolab model is loaded and the check box "interactive" is active, by mouse clicking over a Biolab component, a label with its name will appear. Additional information about the clicked model will appear in the viewer menu.

Augmented Reality viewer

The Augmented Reality Viewer is a generic viewer to load and explore 3D models in physical reality. The viewer provides marker-based tracking. Therefore the end-user device requires a video capture device (e.g., an usual web camera). While a printed pattern is held in the camera's field of view, synthetic information are put the marker's position and the combined video streamed is displayed. Marker-based tracking allows the computation of the inverse cameras position and orientation. Resulting from this, it is possible to locate a 3D model or other synthetic information on the computed position to overlay the camera image. Like the 3D Model viewer the AR viewer can load different formats, like osg, vrml, wrl, lwo, lws, 3ds, dae, etc. Also the complete scene data are available, such as frame rate and the properties of the loaded model. The loaded 3D model can be explored by manipulation of the pattern. By using certain shortcuts the model appearance can be changed (model state, wireframe state, and transparency state).



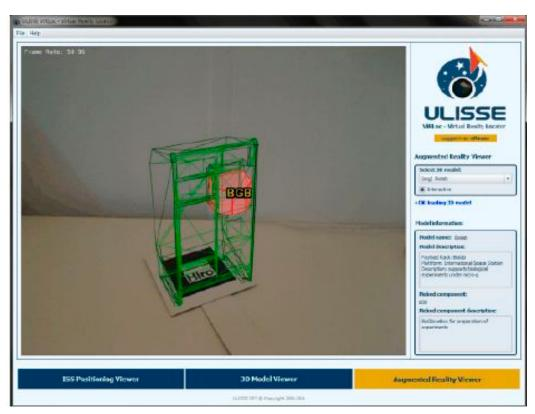


Fig. 7-2. User interface of the Augmented Reality Viewer after loading the inactive Biolab model and selecting a component in wire frame model state.

Like the 3D Model Viewer the AR viewer also supports interactive models by mapping geometry to its semantic meaning. Loading the 3D Biolab model enables a semantic exploration via mouse selection over a Biolab component (see Fig. 7-2). Detailed information about the selected model will appear in the viewer menu.

8. Platform integration

8.1 Platform overview

In the following, the architecture and the integration of components shall be illustrated from various perspectives. The logical view of the components which were used for the ULISSE Demonstrator is shown in Fig. 8-1. The blue cube pictures a schematic view of the ULISSE Knowledge Base, hosting the ULISSE topic maps.

In the Fig. 8-1, experiments which were described by using the Geonetwork application (and thus the ISO19115 based ULISSE metadata standard) are located on the x-axis (Experiment Descriptions).



They are injected into the Knowledge Base through an automatic conversion mechanism (a proprietary XML to Topic Maps converter, conceived by CNES and Space Application Services). The resulting topic maps can be edited and exploited by the ScienceCast application.

On the left side, access to the distributed data archives is enabled by SITools2, which, in its actual state, map file systems to REST web services. Datasets from five USOC's (i.e. B-USOC, SRC PAS, TPZ Naples, DLR MUSC and E-USOC) were made visible and accessible through the ULISSE portal.

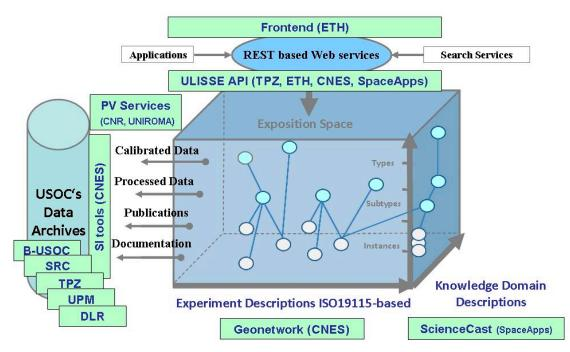


Fig. 8-1. Logical view of integration.

On the top of the picture, the Frontend sits on the Platform API. The Frontend consists of the GUI and programmatically addressable web resources.

8.2 Physical view

The physical view of the ULISSE Demonstrator is represented by the ULISSE Network, shown in Fig. 8-2. The ULISSE Network has to provide communications capabilities for the ULISSE services platform.

This network has been released on five European USOCs/data providers and on one gateway centre. Moreover the ULISSE Demonstrator foresees that some External Users access to data and resources of the ULISSE Demonstrator services platform.



The connected data providers are:

- B-USOC, located at the Royal Observatory of Belgium in Brussels
- SRC PAS, located at Space research Centre in Warsaw
- MUSC USOC, located at DLR premises in Cologne
- MARS USOC, located at Telespazio Naples site
- E-USOC, located at UPM in Madrid
- The Gateway Centre is located at Telespazio premises in Rome.

The data providers nodes are connected to the "ULISSE Gateway Node" using Internet and VPN. This solution allows secure access for data exchange among nodes. The B-USOC and SRC Data Sources are already a public ftp server so it has not been necessary to implement the VPN between ULISSE Gateway Node and these sources. The Promotional Web Portal (provided by MEDES) and the Questionnaire server (provided by ETH) were reverse-proxied through the Internet.

Only the "ULISSE Demonstrator Gateway Node" provides Internet access for the External End User through Secure WEB capabilities.

The ULISSE Network has been tested through dedicated tests and demonstration sessions in several European meetings. Management rules of the Network have been defined, also in the perspective of future expansion with the inclusion of additional resources. The Network is monitored with dedicated tools. As example, Fig. 8-2 shows the architecture of the ULISSE Demonstrator.

8.3 Front end integration

The installation of the ULISSE prototype, the later migration to the server on Telespazio premises as well as the testing and debugging procedures has been performed by ETH Zurich as planned.



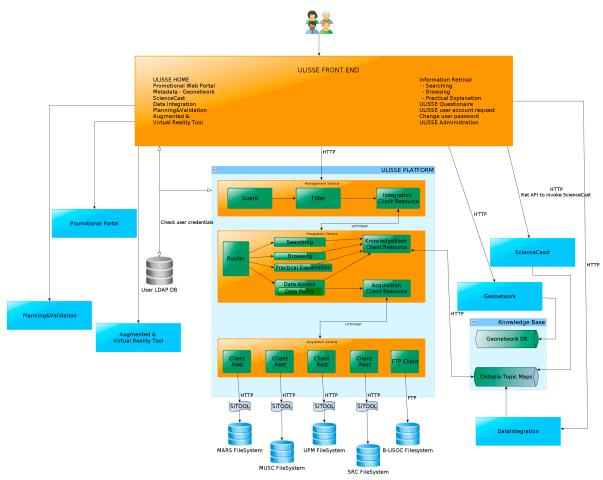


Fig. 8-2. ULISSE Demonstrator architecture.

The user questionnaire designed by TPZ Napoli were integrated on the Select Survey Server of ETH and tied into the ULISSE demonstrator. Fig. 8-3 shows the entrance page to the ULISSE portal. An authenticated user can navigate through the different components and is redirected via the reverse Proxy server.

Due to the different technologies used for the different components we have opted for a reverse proxy scenario where multiple ULISSE server applications running on a single server or on multiple servers inside of a LAN can be reverse proxied as to appear as a monolithic system to the WAN (Internet) and hence to the client/user.

The reverse proxy technology was implemented as Virtual Host with Apache2 on a testing server on the premises of the ETH.



Apache2 is configured by placing directives in plain text configuration files. In addition, other configuration files may be added using the "include" directive, and wildcards can be used to include many configuration files. Any directive may be placed in any of these configuration files. Changes to the main configuration files are only recognized by Apache2 after a restart.

ULISSE FP7 Project	and the second s
WELCOME »	Home
The ULISSE Portal provides the single access point to the network of resources developed for the	Promotional Web Portal
valorisation of the space experiment data. The Portal provides access to the remote repositories where space data are stored and to the	METADATA
tools developed for service provision. It is worth noting that generally data may be a property of the space agencies; ULISSE supports	ScienceCast
users in requiring data access to the responsible agency. The main tools and services available through this Portal are briefly described below and	Data Integration
accessible through the right hand side menu.	Planning & Validation
Virloc »	Information Retrieval
Virloc is a virtual reality tool designed and developed by DLR as part of the ULISSE Project	Demonstrator Questionnaire
viriou is a virtual readity tool designed and developed by DEK as part of the DESSE Project	Ulisse Account Request
ScienceCast »	Change User Password
Service for navigating through the Topic Maps that form the ULISSE Knowledge Base. It provides:	ULISSE Bug Report
Searching topic maps and browsing their content Creating and editing topic maps for the possible extension of the ULISSE Knowledge Base	Ulisse Developer Bugtrack
creating and editing topic maps for the possible extension of the output knowledge base	Ulisse Administration
CMurphi »	DEMONSTRATOR
Sample Projects for CMurphi which heavily lies on the Murphi model checker by Stanford.	Contact

Fig. 8-3. ULISSE Front-end Portal.

Additionally to the first demonstrator implementation the second implementation also allows for instantaneous activation of the entire ULISSE platform on the non secure port 80. Furthermore data sources were registered on a very granular level that complies with ESA policies. Automatized resource registration was not yet implemented and is considered subject for a follow-up project.

9. Experiences and discussions

Many public demonstrations of the ULISSE functionalities have been held on the occasion of scientific congresses and public events. The activities were performed with synergy to various USOC activities, e.g. [12], related to the need to improve knowledge preservation. The demonstrations offered the opportunity to have fruitful discussions with scientists and to gather feedbacks from the user communities after "hands-on" sessions, also with the support of



questionnaires. Almost 100% of replies indicate ULISSE extremely useful; this feedback confirms definitely that a data e-infrastructure is needed for space research.

Scientists recommended that the investigator of the experiment should be involved in the future re-use of the data (pursuing possible cooperation with the new users of the data). This recommendation suggests that cooperative services for the users based on adequate data policies would be advisable for promoting the re-use and exploitation of scientific data. Presently, data re-use is subjected to the ESA data policy, which gives guidelines and rules for authorising the distribution of space data to third parties (not belonging to ESA or to the investigator team). Accessing data through ULISSE has to be approved by ESA, in compliance with the ESA data policy. Nevertheless, the ULISSE experience has highlighted the opportunity to upgrade the data policy, to pursue data exploitation while protecting intellectual property rights of the investigators.

At the same time, interviewed scientists provided the clear indication that the scientific community cannot sustain the non-negligible task of feeding such an infrastructure with databases, repositories and metadata, because scientists are dedicating already a relevant amount of time to the preparation of research proposals and reports. This outcome confirms the necessity of support entities like the USOCs that, for their role in the execution of space experiments, have the required competences and access to the data and related documentation; therefore the exploitation of the USOC network, as proposed in ULISSE, would allow an efficient implementation of a space data infrastructure.

ULISSE may also stimulate international cooperation. In fact, NASA and JAXA representatives have evaluated ULISSE a very interesting platform and are looking for possible cooperation with Europe to exploit this experience. International cooperation between space agencies is recommended to develop a standard approach to knowledge representation and to data policy as well as to ensure global coverage. Moreover, UN representatives are interested in exploiting ULISSE for educational programmers to promote space research and activities in developing countries.

The development of the platform and the tools provided many insights in the technology developments needed. They relate to centralized vs. distributed setups, use of open source software, portability, distributed knowledge integration and interfaces to be supported. A representative dataset has been integrated (see Fig. 9-1). However, the population with metadata, knowledge, datasets and related information proved not to be an easy task. New developments for various supporting tools have been identified including version management and automatic extraction of key information useful in browsing.



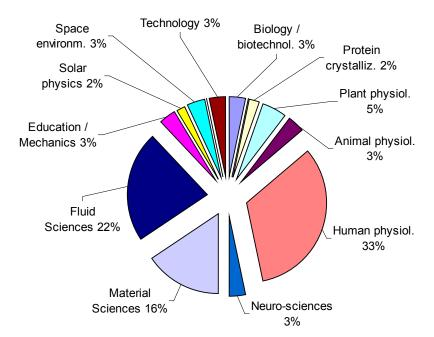


Fig. 9-1. Distribution of the experiment metadata between scientific disciplines.

10. Conclusions

ULISSE, being the first project addressing the preservation and exploitation of the ISS data, has been a pathfinder for a number of technological, operational and legal issues related to ISS data. Through its Demonstrator, ULISSE has proven the feasibility and usefulness of a data e-infrastructure for the exploitation of the ISS data. On this subject, ULISSE has stimulated the interest of the scientific community on one hand, and of space agencies (firstly ESA) on the other hand.

ULISSE contributed in the understanding of interaction with the general public about the benefits produced by the research in space. To this respect, ULISSE has underlined that data reuse would increase the scientific productivity and the return of investment. Therefore, it is expected that these results will pave the way for the establishment of an einfrastructure devoted to the preservation and exploitation of the scientific data produced by the experiments on ISS and other space platforms. The experience gained with ULISSE will ease and accelerate the achievement of this objective.



Acknowledgements

Contributions of the full ULISSE team are gratefully acknowledged. ESA provided support by giving permission of use of various demonstration datasets. The YaMCS library was developed by Space Applications Services and kindly made available for the project. The work has received funding from the European Commission through the Seventh Framework Programme (FP7/2007-2013) under the Space Theme, under grant agreement n°218815 for the ULISSE Project.

References

- [1] ULISSE project page: http://www.ULISSE-space.eu/.
- [2] Laboratory Science with Space Data, D. Beysens, L. Carotenuto, J.W.A. van Loon, M. Zell (Eds), Springer 2011.
- [3] SITools 2: http://sitools2.sourceforge.net/
- [4] D. Damen, and Patriksson, M. Putting Topic Maps to REST, TMRA 2010 conference, Leipzig.
- [5] A. Cesta and S. Fratini. The Timeline Representation Framework as a Planning and Scheduling Software Development Environment. In PlanSIG-08. Proc. of the 27th Workshop of the UK Planning and Scheduling Special Interest Group, Edinburgh, UK, December 11-12, 2008.
- [6] S. Fratini, F. Pecora, and A. Cesta. Unifying Planning and Scheduling as Timelines in a Component-Based Perspective. Archives of Control Sciences, 18(2):231–271, 2008.
- [7] A. Cesta, A. Finzi, S. Fratini, A. Orlandini, E. Tronci. Flexible Plan Verification: Feasibility Results. Fundamenta Informaticae. 107(2-3): 111-137, 2011.
- [8] A. Cesta, S. Fratini, A. Orlandini, R. Rasconi. A Planning and Scheduling Service for the ULISSE Platform. In proc. of the IEEE 4th International Conference on Space Mission Challenges for Information Technology (SMC-IT 2011). Pages: 35-42. ISBN: 978-1-4577-0712-4. Digital Object Identifier: 10.1109/SMC-IT.2011.26. IEEE Conference Publications. 2011.
- [9] BEST:http://logiciels.cnes.fr/BEST/EN/best.htm
- [10] N. Mihalache and L. Steinicke, YAMCS A Lightweight Open-Source Mission Control Systems Used In Columbus Payloads Operations, Proceedings DASIA 2011, ESA SP-694.
- [11] D. Markov-Vetter, A. Lehmann, O. Staadt, U. Mittag, Future Interface Technologies For Manned Space Mission, IAC-11.A1.1.11

NLR-TP-2012-347



[12] G.I Sören-Schwartze, R. Willnecker, S. Sous - Data and Information Management of ISS Payload And Experiment Data, Proceedings of 62nd International Astronautical Congress, Cape Town, SA, IAC-11-D5.2.8



Appendix A IAC presentation

COLLABORATION ON ISS EXPERIMENT DATA AND KNOWLEDGE REPRESENTATION

E.A. Kuijpers (NLR), L. Carotenuto (Telespazio),

J.-C. Malapert (CNES),

D. Markov-Vetter(DLR),

I. Melatti (UniRoma),

A. Orlandini (ISTC),

R. Pinchuk (SAS),

ULISSE team





USOCs KnowLedge Integration and dissemination for Space Science and Exploration



Motivation

Space data peculiarity:

SEVENTH FRAMEWORK

- Large range of scientific domains;
- > Long preparation time of space experiments;
- Large costs of space missions;
- Repetition of successful space experiments requires long time and is expensive as well
- > Rigorous peer review experiment selection



 Space data is precious and has very relevant scientific value
 Need for Preservation and Exploitation
 ULISSE: USOCs knowLedge Integration and dissemination for ISS and Exploration
 IAC 2010 intermediate results in 2nd year

2012

ULISSE presentation

2

ULISSE





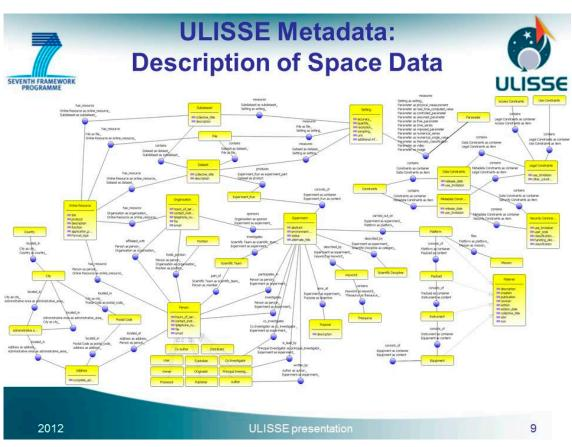












Auter name (1) (1) (2) (2) (V)	PROCEAL @ Source of the category * (LISSE The problem barray part, * (LISSE FEP 7 Project) ULDESC ULDESC Field and the category of the category o	PROGRA Searching Service	Higtory Bookmarks Ipols Help for the category × 🚯 ULISSE - The porta							
International figure space with the service of the service	Australization Control		for the category × Involuse - The porta	the second second second						ULIS
Untertication Requir Ausgenergisting Epsilon Impac Heiz Stell Pos Stell Heiz Spannung (1) (1) (1) (1) (1) (1) (1) (1) (1) (1)	Internitation Regult Auser news Chipace Cerritory ext Construction 0.0000 0.0000 0.1600 1.0122 0.0013 36.1093 1.2136 2.0055 1.0661 Construction 0.0000 0.0000 0.1600 1.0122 0.0013 36.1093 1.2136 2.0055 1.0661 Construction 0.0000 0.0000 0.1600 1.0122 0.0105 36.1999 12.1458 2.0046 1.0566 Construction 0.0000 0.0000 0.1600 1.0122 0.0105 36.1999 12.1458 2.0046 1.0566 Construction 0.0000 0.0000 0.1600 1.0122 0.0105 36.1999 12.1458 2.0046 1.0566 Construction 0.0000 0.0000 0.1600 1.0122 0.0105 36.1999 12.1458 2.0046 1.0566 Construction 0.0000 0.0000 0.1600 1.0122 0.0105 36.1991 12.1458 2.0046 1.0561 1.0474.9300 1.0666 <t< th=""><th>Contraction of the second</th><th>space.eu https://dbs.ulisse-space.eu/api//b</th><th></th><th>f2008 khoefer alnu/sc</th><th>ientific data</th><th>- C</th><th>- Google</th><th></th><th>0010</th></t<>	Contraction of the second	space.eu https://dbs.ulisse-space.eu/api//b		f2008 khoefer alnu/sc	ientific data	- C	- Google		0010
Imministration Regult 	untertication Regrin		ULISSE	Carles In 1		11000	11119	SE EP7 Pro	iect -	
Itentication Regult Ausername Ausername	File Modifica Visualizza Inserisci Formato ? Image: Start Time: 40476.25 Auser new Start Time: 40476.25 Absolute 2 eit T Impac Ausgangssig Epsilon Impac Heiz Stell Pos Stell Heiz Spannung Pos Spannung (t) (Timpac) (Sig Impac) (e impac) (Huste) (Huste) (Hucon) (Hicon) (Bicon) (Picon) (Hoar) (mbac) (mbac				10000	1 Internet	OLIS	SE EE TTO	Jeec	
Pile Modifica Visualizza Inserisci Formato ? Image: Status <	File Modifica Visualizza Inserisci Formato ? Parabolalio: 19 Pactabolalio: 19 Pac	1	T 10,00000111,0-1							
withentication Regult Image: State 1 (1) Imag	uthenication Reguin 2 A user name 2 A user name 40474.9000 0.0000 0.1600 0.0000 0.0000 0.1600 1.0126 0.0000 0.0000 0.1600 1.0126 0.0105 36.1678 0.0000 0.0000 0.1600 1.0126 0.0105 36.1979 12.1458 2.0048 1.0561 10071.8900 0.0000 0.0000 0.1600 1.0126 0.0105 36.1979 12.1458 2.0048 1.0561 100747.8900 0.0000 0.0000 0.1600 1.0126 0.0105 36.1979 12.1458 2.0048 1.0561 100747.8900 0.0000 0.0000 0.1600 1.0126 0.0105 36.1279 12.2163 2.0048 1.0561 100747.8900 0.0000 0.0000 0.1600 1.0126 0.0105 36.1270 12.2363 2.0055 1.0643 10474.9500 0.0000 0.0000 0.1600 1.0127 0.0103 36.1676 12.2163 2.0041 1.0564 10474.9500 0.00000			and the second	2					
Ausername Ausername <t< td=""><td>Internication Regult Ausor news Ausor news Password: Password: Password: Password: Part Abol 0.0000 Password: Password:</td><td></td><td></td><td></td><td></td><td></td><td></td><td></td><td></td><td></td></t<>	Internication Regult Ausor news Ausor news Password: Password: Password: Password: Part Abol 0.0000 Password: Password:									
Intentication Regur Ausername Secure (Histor) (Intentication Regur Ausername Ausername 0.0000 0.0000 0.1600 1.0127 0.0105 36.1979 12.1456 2.0048 1.0568 Ausername Ausername (Puste) (Hucon) (Puste) (Intentication Regur Ausername Ausername Ausername (Puste) (Intentication Regur (Puste) (Puste) (Intentication Regur (Puste) (Puste) (Puste) (Puste) (Puste) (Puste) <td>Interication Regult Parabolavio 19 Ausor nove Club and an analysis Secure* (Pucon) (Pucon) (Pucon) (Bicon) (Pucon) (Pucon)</td> <td></td> <td></td> <td></td> <td>]</td> <td></td> <td></td> <td></td> <td></td> <td></td>	Interication Regult Parabolavio 19 Ausor nove Club and an analysis Secure* (Pucon) (Pucon) (Pucon) (Bicon) (Pucon)]					
auteriani Pate: 2009/04/11 Material: NiAl4 DayOfflight: 4 SystemStartTime: 40476.25 Subsoluté 22tit T Impac (Euste) (Fuctor)	atterial: NiAl4 Material: NiAl4 Boolute 2::::::::::::::::::::::::::::::::::::									
Ausername Material: NiAl4 Derivation Regular Ausername Ausername C() (Timpac) (Sig Timpac) (e_impac) (Huste) (Puste) (Hucon) (Pucon) (Hicon) (Picon) (Internation Regult Auser name Auser name Baser name Auser name Baser name Baser name Control Auser name Baser name Control Baser name Control Control Baser name Control									
augr nore DayOf light: 4 SystemStartTime: 40476.25 augr nore (1 mpac) (3 mpac) (e mpac) (Fusce)	athentication Regult PayOff light: 4 SystemStartTime: 40076.25 Mobilute 2:eit T Impac Ausgangesig Epsilon Impac Heiz Stell Pos Stell Heiz Spannung Pos Spannung (t) (Timpac) (Sig Impac) (Big Understanderst									
uthenication Raquir Systems: artTime: 40476.25 Ausonance (Fusce) (Fusce)<	uhenication Regut Systems: artTime: 40476.25 Absolute Zeit Timea: 40476.25 Ausgangssig Epsilon Impac Heiz Stell Pos Stell Heiz Spannum, Pos Spannum, Picon (Hucon) (Pucon) (Hicon) (Picon) (Hic									
Absolute Zeit Timpac Ausgangssig Epsilon Heiz Stell Pos Stell Heiz Stell	uhenlication Reguin Ausgrangssig Epsilon Impac Heis Stell Pos Stell Heis Spannung Pos Spannung (Picon) uhenlication Reguin (Sig Impac) (Eumpac) (Huste) (Puste) (Hucon) (Pucon) (Hicon) (Pucon) uhenlication Reguin (Sig Impac) (U) (V) (V) (I) (I) (II) (III) (IIII) (IIIII) (IIII) (IIII) (76.25						
withentication Regult httms:sex,xx {1°C] (V)	uthentication Reguin Inhumeries,xx (*C) (V)				angssig Epsi	lon Impac	Heiz Stell	Pos Stell F	leiz Spannung	Pos Spannung
uthentication Require 0.0000 0.0000 0.1600 1.0127 0.0105 36.1979 12.1458 2.0048 1.0562 uthentication Require 0.0000 0.0000 0.1600 1.0127 0.0105 36.1979 12.1458 2.0048 1.0562 uthentication Require 0.0000 0.0000 0.1600 1.0127 0.0105 36.1979 12.1458 2.0055 1.0643 uthentication Require 0.0000 0.0000 0.1600 1.0127 0.0108 36.1979 12.1458 2.0055 1.0643 uthentication Require 0.0000 0.0000 0.1600 1.0127 0.0108 36.1979 12.1458 2.0055 1.0643 uthentication Require 0.0000 0.0000 0.1600 1.0127 0.0103 36.1974 12.0182 2.0055 1.0643 uthentication Require 0.0000 0.0000 0.1600 1.0127 0.0101 36.1974 12.1432 2.0044 1.0556 uthentication Require 0.0000 0.0000 0.1600 1.0127 0.0103 36.1663 12.21715 2.0041 1.0562<	uthentication Regult 40474.9000 0.0000 0.1600 1.0127 0.0105 36.1979 12.1458 2.0048 1.0564 uthentication Regult 40474.9000 0.0000 0.0000 0.1600 1.0127 0.0105 36.1979 12.1458 2.0048 1.0564 authentication Regult 40474.9100 0.0000 0.0000 0.1600 1.0127 0.0105 36.1979 12.1458 2.0048 1.0564 authentication Regult 40474.9200 0.0000 0.0000 0.1600 1.0126 0.0105 36.2130 12.2463 2.0025 1.0643 authentication Regult 40474.9200 0.0000 0.0000 0.1600 1.0126 0.0105 36.1979 12.1458 2.0025 1.0643 authentication Regult 40474.9200 0.0000 0.0000 0.1600 1.0126 0.0105 36.1974 12.1458 2.0025 1.0643 authentication Regult 40474.9500 0.0000 0.0000 0.1600 1.0127 0.0103 36.1603 12.1432 2.0044 1.0564 authentication Regult 40474.9600 0.		(t) (Timpac) (S	ig_Impac) (e_i	mpac) (Hus	te) (Pus	te) (Huce	on) (Pucon)	(Hicon)	(Picon)
athentication Raguin 40474,9000 0.00000 0.1600 1.0126 0.0105 36.2130 12.2363 2.0055 1.0643 athentication Raguin 40474,9100 0.0000 0.0000 0.1600 1.0127 0.0108 36.1603 12.2463 2.0055 1.0643 athentication Raguin 40474,9200 0.0000 0.0000 0.1600 1.0127 0.0108 36.1603 12.2463 2.0055 1.0658 40474,9200 0.0000 0.0000 0.1600 1.0127 0.0108 36.2055 12.1407 2.0058 1.0658 40474,9200 0.0000 0.0000 0.1600 1.0127 0.0108 36.1678 12.2162 2.0032 1.0658 40474,9500 0.0000 0.0000 0.1600 1.0127 0.0105 36.1678 12.2162 2.0032 1.0658 40474,9800 0.0000 0.0000 0.1600 1.0127 0.0105 36.1678 12.2162 2.0051 1.0658 40474,9800 0.0000 0.0000 0.1600 1.0127 0.0105 36.1678 12.4132 2.0051 1.0544 <td>athentication Regult 40474,9000 0.0000 0.0000</td> <td></td> <td></td> <td></td> <td></td> <td></td> <td></td> <td></td> <td></td> <td></td>	athentication Regult 40474,9000 0.0000 0.0000									
uthentication Require 40474,9100 0.0000 0.1600 1.0127 0.0108 36.1603 12.2463 2.0025 1.0658 2 Auser rown 40474,9200 0.0000 0.1600 1.0127 0.0108 36.1603 12.2463 2.0025 1.0658 3 Auser rown 40474,9200 0.0000 0.1600 1.0127 0.0108 36.2092 12.2136 2.0055 1.0658 40474,9300 0.0000 0.0000 0.1600 1.0127 0.0108 36.2092 12.2136 2.0055 1.0658 40474,9300 0.0000 0.0000 0.1600 1.0127 0.0101 36.1503 12.1407 2.0051 1.0658 40474,9500 0.0000 0.0000 0.1600 1.0127 0.0104 36.1663 12.2715 2.0041 1.0658 40474,9500 0.0000 0.0000 0.1600 1.0127 0.0103 36.1673 12.1458 2.0025 1.0658 40474,9800 0.0000 0.0000 0.1600 1.0127<	uthentication Require 40474.9100 0.0000 0.0000 0.1600 1.0127 0.0108 36.1603 12.2463 2.0025 1.0653 Auser name Auser name 04074.9200 0.0000 0.1600 1.0126 0.0105 36.2092 12.2136 2.0025 1.0653 Muser name 04074.9200 0.0000 0.0000 0.1600 1.0127 0.0108 36.2092 12.2136 2.0055 1.0653 Voor name 04074.9300 0.0000 0.0000 0.1600 1.0127 0.0108 36.1094 12.1432 2.0055 1.0653 Voor name 04074.9500 0.0000 0.0000 0.1600 1.0127 0.0104 36.1064 12.2715 2.0041 1.0633 40474.9500 0.0000 0.0000 0.1600 1.0127 0.0105 36.1603 12.1458 2.0025 1.0633 40474.9800 0.0000 0.0000 0.1600 1.0127 0.0105 36.1603 12.1458 2.0051 1.0651 40474.9800 0.0000 0.0000 0.1600 1.0127 0.0105 36.1603 <t< td=""><td></td><td></td><td></td><td></td><td></td><td></td><td></td><td></td><td></td></t<>									
uhentication Requir 40474,9200 0.0000 0.1600 1.0126 0.0105 36.2092 12.2136 2.0058 1.0638 Auser name Secure* 40474,9200 0.0000 0.1600 1.0126 0.0105 36.2092 12.2136 2.0058 1.0638 Ver Name:	uthentication Reguin 40974,9200 0.0000 0.0000									
Auser name Secure* 40474,9300 0.0000 0.1000 0.1600 1.0127 0.0108 36.2055 12.1407 2.0055 1.0565 Year Name Secure* 40474,9300 0.0000 0.1600 1.0127 0.0108 36.2055 12.1407 2.0055 1.0565 User Name Secure* 40474,9500 0.0000 0.1600 1.0127 0.0101 36.1904 12.1432 2.0041 1.0656 User Name Password: 40474,9500 0.0000 0.1600 1.0127 0.0101 36.1964 12.2152 2.0041 1.0653 Ver Name:	A user name Secure* 40474.9300 0.0000 0.0000 0.1600 1.0127 0.0108 36.2055 12.1407 2.0055 1.056 Year Name Secure*	uthentication Require								
A user name Secure' 40474,9400 0.0000 0.0000 0.1600 1.0129 0.0101 36.1904 12.1432 2.0044 1.0565 User name Secure' 40474,9400 0.0000 0.1600 1.0129 0.0101 36.1904 12.1432 2.0044 1.0565 User name Secure' 0474,9500 0.0000 0.1600 1.0126 0.0105 36.1678 12.2162 2.0032 1.0680 40474,9700 0.0000 0.0000 0.1600 1.0127 0.0105 36.1678 12.2162 2.0053 1.0688 40474,9900 0.0000 0.0000 0.1600 1.0127 0.0107 36.2017 12.2363 2.0051 1.0688 40474,9900 0.0000 0.0000 0.1600 1.0127 0.0107 36.2431 12.158 2.0051 1.0614 40475,0000 0.0000 0.1600 1.0127 0.0107 36.1678 12.2413 2.0035 1.0662 40475,0000 0.0000 0.0000 0.1600 1.0129 0.0105	A user name A user name 4 user name 1 0071, 9400 0.0000 0.1000 0.1029 0.0101 36.1904 12.1432 2.0044 1.0653 User name 40074, 9500 0.0000 0.1600 1.0129 0.0101 36.1678 12.2162 2.0041 1.0653 Ver name 40074, 9500 0.0000 0.1600 1.0127 0.0104 36.1676 12.2162 2.0031 1.0653 40474, 9700 0.0000 0.0000 0.1600 1.0127 0.0105 36.1676 12.2163 2.0041 1.0684 40474, 9700 0.0000 0.0000 0.1600 1.0127 0.0105 36.12017 12.2363 2.0051 1.0684 40474, 9900 0.0000 0.0000 0.1600 1.0127 0.0107 36.2431 12.1256 2.0074 1.0684 40475,0100 0.0000 0.0000 0.1600 1.0127 0.0107 36.2057 12.2589 2.0051 1.0684 40475,0100 0.0000 0.0000 0.1600	uthentication Requi								
Secure* 40474.9500 0.0000 0.1600 1.0125 0.0105 36.1678 12.2162 2.0032 1.0660 User Name: 40474.9500 0.0000 0.1600 1.0125 0.0105 36.1678 12.2162 2.0032 1.0660 Ver Name: 40474.9500 0.0000 0.1600 1.0127 0.0104 36.1661 12.2715 2.0041 1.0680 Ver Name: 40474.9700 0.0000 0.1600 1.0127 0.0105 36.1603 12.1458 2.0025 1.0574 Ver Varty-9800 0.0000 0.1600 1.0127 0.0105 36.1603 12.1458 2.0025 1.0574 Ver Varty-9800 0.0000 0.1600 1.0127 0.0105 36.1603 12.1458 2.0025 1.0544 Ver Varty-9800 0.0000 0.1600 1.0127 0.0107 36.2017 12.1986 2.0051 1.0654 Ver Varty-9800 0.0000 0.1600 1.0129 0.0105 36.1678 12.2413 2.0035 1.0654	Secure* 40474.9500 0.0000 0.1600 1.0122 0.0102 36.1678 12.2162 2.0032 1.0633 User Name:	A user name								
User Name: 40474.9600 0.0000 0.0000 0.1600 1.0127 0.0104 36.1866 12.2715 2.0041 1.0688 Password: 40474.9600 0.0000 0.1600 1.0127 0.0104 36.1866 12.2715 2.0041 1.0688 Password: 40474.9600 0.0000 0.1600 1.0124 0.0105 36.1603 12.1458 2.0053 1.0661 40474.9900 0.0000 0.1600 1.0127 0.0107 36.2017 12.1868 2.0074 1.0544 40475.0000 0.0000 0.1600 1.0127 0.0107 36.2055 12.2589 2.0055 1.0651 40475.0100 0.0000 0.1600 1.0127 0.0107 36.2055 12.2589 2.0055 1.0661 40475.0200 0.0000 0.1600 1.0129 0.0105 36.1678 12.2413 2.0030 1.0662 40475.0400 0.0000 0.1600 1.0127 0.0107 36.1791 12.1206 2.0041 1.0544	User Name: Password: 10474.9600 0.0000 0.0000 0.1600 1.0127 0.0104 36.1866 12.2715 2.0041 1.0686 Password: 10474.9800 0.0000 0.0000 0.1600 1.0127 0.0105 36.1603 12.1458 2.0025 1.057 40474.9800 0.0000 0.0000 0.1600 1.0127 0.0105 36.1603 12.1458 2.0025 1.057 40474.9900 0.0000 0.0000 0.1600 1.0127 0.0107 36.2431 12.1256 2.0074 1.054 40475.0100 0.0000 0.0000 0.1600 1.0127 0.0110 36.2017 12.1986 2.0051 1.0661 40475.0100 0.0000 0.0000 0.1600 1.0127 0.0110 36.2055 12.2589 2.0055 1.067 40475.0100 0.0000 0.0000 0.1600 1.0129 0.0105 36.1678 12.2413 2.0030 1.0666 40475.0300 0.0000 0.0000 0.1600 1.0129 0.0105 36.1415 12.1910 2.0018 10.054 40475.0500 0.0000 0.0000 0.1600 1.0127 0.0107 36.1751 12.1910 2.0018 10.054 40475.0500 0.0000 0.0000 0.1600 1.0129 0.0105 36.1415 12.1910 2.0018 10.054 40475.0500 0.0000 0.0000 0.1600 1.0127 0.0107 36.1751 12.1910 2.0018 10.054 40475.0500 0.0000 0.0000 0.1600 1.0127 0.0107 36.155 12.2061 2.0028 1.054 40475.0500 0.0000 0.0000 0.1600 1.0127 0.0107 36.155 12.2061 2.0028 1.054 40475.0500 0.0000 0.0000 0.1600 1.0127 0.0107 36.155 12.2061 2.0028 1.054 40475.0500 0.0000 0.0000 0.1600 1.0127 0.0107 36.155 12.2061 2.0028 1.054 40475.0500 0.0000 0.0000 0.1600 1.0127 0.0107 36.155 12.2061 2.0028 1.054 40475.0500 0.0000 0.0000 0.1600 1.0127 0.0107 36.155 12.2061 2.0028 1.054 40475.0500 0.0000 0.0000 0.1600 1.0127 0.0107 36.155 12.2061 2.0028 1.054 40475.0500 0.0000 0.0000 0.1600 1.0127 0.0107 36.155 12.2061 2.0028 1.054 40475.0500 0.0000 0.0000 0.1600 1.0127 0.0107 36.155 12.2061 2.0028 1.054 40475.0500 0.0000 0.0000 0.1600 1.0127 0.0107 36.155 12.2061 2.0028 1.054 40475.0500 0.0000 0.0000 0.1600 1.0127 0.0107 36.155 12.2061 2.0028 1.054 40475.0500 0.0000 0.0000 0.1600 1.0127 0.0107 36.155 12.2061 2.0028 1.054 40475.0500 0.0000 0.0000 0.1600 1.0127 0.0107 36.155 12.2061 2.0028 1.054 40475.0500 0.0000 0.0000 0.1600 1.0127 0.0107 36.155 12.2061 2.0028 1.054 40475.0500 0.0000 0.0000 0.1600 1.0127 0.0107 36.155 12.2061 2.0028 1.054 40475.0500 0.0000 0.0000 0.1600 1.0127 0.0107 3									
Password: 40474,9700 0.0000 0.0000 0.1600 1.0124 0.0105 36.2017 12.2363 2.0053 1.0661 Password: 40474,9700 0.0000 0.1600 1.0127 0.0105 36.2017 12.2363 2.0053 1.0661 Password: 40474,9900 0.0000 0.1600 1.0127 0.0105 36.2017 12.2363 2.0053 1.0661 40474,9900 0.0000 0.1600 1.0127 0.0105 36.2017 12.2363 2.0051 1.0543 40475,000 0.0000 0.1600 1.0127 0.0101 36.2017 12.1986 2.0051 1.0544 40475,000 0.0000 0.1600 1.0127 0.0110 36.2017 12.1986 2.0051 1.0544 40475,0200 0.0000 0.0000 0.1600 1.0129 0.0105 36.1678 12.2413 2.0030 1.0662 40475,0300 0.0000 0.1600 1.0127 0.0105 36.1415 12.1910 2.0041 1.0544	Add74.9700 0.0000 0.0000 0.1600 1.0124 0.0105 36.2017 12.2363 2.0053 1.066 Password: Add74.9800 0.0000 0.1600 1.0124 0.0105 36.2017 12.2363 2.0053 1.066 Password: Add74.9800 0.0000 0.0000 0.1600 1.0127 0.0105 36.2017 12.2363 2.0053 1.066 Add74.9800 0.0000 0.0000 0.1600 1.0127 0.0105 36.2017 12.2363 2.0053 1.066 40474.9800 0.0000 0.0000 0.1600 1.0127 0.0105 36.2017 12.256 2.0074 1.054 40475.0000 0.0000 0.0000 0.1600 1.0127 0.0107 36.2017 12.1986 2.0051 1.064 40475.0200 0.0000 0.0000 0.1600 1.0129 0.0105 36.1678 12.2413 2.0030 1.0661 40475.0300 0.0000 0.0000 0.1600 1.0129 0.0105 <	Harry Marrier								
40474.9800 0.0000 0.1600 1.0127 0.0105 36.1603 12.1456 2.0023 1.054 40474.9800 0.0000 0.0000 0.1600 1.0127 0.0105 36.2017 12.1556 2.0023 1.0544 40475.0000 0.0000 0.1600 1.0127 0.0110 36.2017 12.1986 2.0051 1.0544 40475.0000 0.0000 0.1600 1.0127 0.0110 36.2017 12.1986 2.0051 1.0612 40475.0200 0.0000 0.1600 1.0129 0.0105 36.1678 12.2413 2.0030 1.0662 40475.0400 0.0000 0.1600 1.0129 0.0105 36.1415 12.1910 2.0031 1.0662 40475.0400 0.0000 0.1600 1.0127 0.0105 36.1415 12.1910 2.0041 1.0544 40475.0500 0.0000 0.1600 1.0127 0.0107 36.1791 12.1206 2.0041 1.0544 40475.0600 0.0000 0.1600	40474.9800 0.0000 0.1600 1.0127 0.0105 36.1603 12.1456 2.0025 1.054 40474.9800 0.0000 0.0000 0.1600 1.0127 0.0105 36.2031 12.1256 2.0074 1.054 40475.0000 0.0000 0.1600 1.0127 0.0107 36.2017 12.1986 2.0051 1.054 40475.0000 0.0000 0.1600 1.0127 0.0107 36.2017 12.1986 2.0051 1.064 40475.0200 0.0000 0.1600 1.0129 0.0105 36.1475 12.2413 2.0030 1.0661 40475.0300 0.0000 0.1600 1.0129 0.0105 36.1415 12.1910 2.0014 1.0621 40475.0500 0.0000 0.1600 1.0127 0.0107 36.1205 12.1734 2.0062 1.0614 40475.0600 0.0000 0.1600 1.0127 0.0107 36.1565 12.2061 2.0028 1.0614 40475.0600 0.0000 0.1600 <td< td=""><td>User Ivallie;</td><td>40474.9700 0.0000</td><td>0.0000</td><td></td><td>1.0124</td><td>0.0105</td><td>36.2017 1</td><td>2.2363 2.0053</td><td>3 1.0661</td></td<>	User Ivallie;	40474.9700 0.0000	0.0000		1.0124	0.0105	36.2017 1	2.2363 2.0053	3 1.0661
40475.0000 0.0000 0.1600 1.0127 0.0110 36.2017 12.1986 2.0051 1.0615 40475.0200 0.0000 0.1600 1.0127 0.0110 36.2017 12.1986 2.0051 1.0615 40475.0200 0.0000 0.1600 1.0129 0.0105 36.1678 12.2589 2.0031 1.0661 40475.0200 0.0000 0.1600 1.0129 0.0105 36.1678 12.2413 2.0030 1.0664 40475.0300 0.0000 0.1600 1.0129 0.0105 36.1415 12.1910 2.0018 1.0624 40475.0500 0.0000 0.1600 1.0127 0.0105 36.1415 12.1910 2.0018 1.0624 40475.0600 0.0000 0.1600 1.0127 0.0107 36.1205 12.1734 2.0062 1.0544 40475.0600 0.0000 0.1600 1.0127 0.0107 36.1565 12.2011 2.0028 1.0544 40475.0600 0.00000 0.1600 1.0127	40475.0000 0.0000 0.1600 1.0127 0.0110 36.2017 12.1996 2.0051 1.0612 40475.0100 0.0000 0.1600 1.0127 0.01107 36.2057 12.2589 2.0051 1.0612 40475.0200 0.0000 0.1600 1.0129 0.0107 36.1678 12.2589 2.0051 1.0612 40475.0200 0.0000 0.1600 1.0129 0.0105 36.1678 12.2413 2.0031 1.0662 40475.0300 0.0000 0.1600 1.0129 0.0105 36.1415 12.1910 2.0018 1.0624 40475.0400 0.0000 0.1600 1.0127 0.0105 36.1415 12.1910 2.0018 1.0624 40475.0500 0.0000 0.1600 1.0127 0.0107 36.1915 12.106 2.0041 1.0524 40475.0600 0.0000 0.1600 1.0127 0.0107 36.1565 12.2061 2.0028 1.0511 40475.0600 0.0000 0.1600 1.0127	Password:	40474.9800 0.0000	0.0000	0.1600	1.0127	0.0105	36.1603 1	2.1458 2.0025	5 1.0575
40475.0100 0.0000 0.0000 0.1600 1.0129 0.0105 36.1678 12.2589 2.0055 1.0670 40475.0200 0.0000 0.0000 0.1600 1.0129 0.0105 36.1678 12.2413 2.0030 1.0660 40475.0300 0.0000 0.0000 0.1600 1.0129 0.0105 36.1678 12.2413 2.0030 1.0660 40475.0400 0.00000 0.0000 0.1600 1.0127 0.0107 36.1791 12.1206 2.0041 1.0540 40475.0500 0.0000 0.0000 0.1600 1.0127 0.0108 36.2205 12.1734 2.0062 1.0590 40475.0500 0.0000 0.0000 0.1600 1.0127 0.0107 36.1565 12.1734 2.0062 1.0590 40475.0500 0.0000 0.0000 0.1600 1.0127 0.0107 36.1565 12.1734 2.0028 1.0610	40475.0100 0.0000 0.1600 1.0130 0.0107 36.2055 12.2589 2.0055 1.067 40475.0200 0.0000 0.1600 1.0129 0.0105 36.1678 12.2413 2.0030 1.0667 40475.0200 0.0000 0.1600 1.0129 0.0105 36.1678 12.2413 2.0030 1.0662 40475.0400 0.0000 0.1600 1.0127 0.0107 36.1791 12.1206 2.0041 1.054 40475.0500 0.0000 0.1600 1.0127 0.0107 36.1565 12.2061 2.0062 1.0611 40475.0500 0.0000 0.1600 1.0127 0.0107 36.1791 12.1206 2.0041 1.054 40475.0600 0.0000 0.1600 1.0127 0.0107 36.1565 12.2061 2.0028 1.0611 40475.0600 0.0000 0.1600 1.0127 0.0107 36.1565 12.2061 2.0028 1.0611 40475.0600 0.0000 0.1600 1.0127 <t< td=""><td></td><td>40474.9900 0.0000</td><td>0.0000</td><td>0.1600</td><td>1.0127</td><td>0.0107</td><td>36.2431 1</td><td>2.1256 2.0074</td><td>4 1.0544</td></t<>		40474.9900 0.0000	0.0000	0.1600	1.0127	0.0107	36.2431 1	2.1256 2.0074	4 1.0544
40475.0200 0.0000 0.1600 1.0129 0.0105 36.1678 12.2413 2.0030 1.0666 40475.0300 0.0000 0.1600 1.0129 0.0105 36.1478 12.413 2.0030 1.0666 40475.0400 0.0000 0.1600 1.0127 0.0105 36.1415 12.1910 2.0031 1.0666 40475.0400 0.0000 0.1600 1.0127 0.0107 36.1791 12.1206 2.0041 1.0544 40475.0500 0.0000 0.1600 1.0126 0.0108 36.2205 12.1734 2.0062 1.0544 40475.0600 0.0000 0.1600 1.0127 0.0107 36.1565 12.2061 2.0028 1.0542 40475.0600 0.0000 0.1600 1.0127 0.0107 36.1565 12.2061 2.0028 1.0542 40475.0600 0.0000 0.1600 1.0127 0.0107 36.1565 12.2061 2.0028 1.0544	40475.0200 0.0000 0.0000 1.0129 0.0105 36.1678 12.2413 2.0030 1.066 40475.0300 0.0000 0.1600 1.0129 0.0105 36.1415 12.1910 2.0018 1.066 40475.0400 0.0000 0.1600 1.0129 0.0105 36.1415 12.1910 2.0018 1.062 40475.0500 0.0000 0.1600 1.0127 0.0107 36.1791 12.1206 2.0041 1.052 40475.0600 0.0000 0.1600 1.0126 0.0108 36.2205 12.1734 2.0062 1.059 40475.0600 0.0000 0.1600 1.0127 0.0107 36.1565 12.2061 2.0028 1.059 40475.0600 0.0000 0.1600 1.0127 0.0107 36.1565 12.2061 2.0028 1.061 4									
40475.0300 0.0000 0.0000 1.0129 0.0105 36.1415 12.1910 2.0018 1.0620 40475.0300 0.0000 0.1600 1.0127 0.0107 36.1791 12.1206 2.0041 1.0544 40475.0500 0.0000 0.1600 1.0127 0.0107 36.1565 12.2061 2.0028 1.0544 40475.0600 0.0000 0.1600 1.0127 0.0107 36.1565 12.2061 2.0028 1.0544 40475.0600 0.0000 0.1600 1.0127 0.0107 36.1565 12.2061 2.0028 1.0544 40475.0600 0.0000 0.1600 1.0127 0.0107 36.1565 12.2061 2.0028 1.0544 40475.0600 0.0000 0.1600 1.0127 0.0107 36.1565 12.2061 2.0028 1.0618	40475.0300 0.0000 0.1600 1.0129 0.0105 36.1415 12.1910 2.0018 1.0624 40475.0400 0.0000 0.1600 1.0127 0.0105 36.1415 12.1210 2.0018 1.0544 40475.0400 0.0000 0.1600 1.0127 0.0107 36.1791 12.1206 2.0041 1.0544 40475.0500 0.0000 0.1600 1.0127 0.0107 36.1565 12.2051 2.0028 1.0594 40475.0500 0.0000 0.1600 1.0127 0.0107 36.1565 12.2051 2.0028 1.0594 40475.0500 0.0000 0.1600 1.0127 0.0107 36.1565 12.2051 2.0028 1.0594 40475.0500 0.0000 0.1600 1.0127 0.0107 36.1565 12.2051 2.0028 1.0594 40475.0500 0.0000 0.1600 1.0127 0.0107 36.1565 12.2051 2.0028 1.0594 40475.0500 0.0000 0.1600 1.0127									
40475.0400 0.0000 0.0000 0.1600 1.0127 0.0107 36.1791 12.1206 2.0041 1.0544 40475.0500 0.0000 0.0000 0.1600 1.0126 0.0108 36.2205 12.1734 2.0062 1.0594 40475.0600 0.0000 0.1600 1.0127 0.0107 36.1565 12.2061 2.0028 1.0610 40475.000 0.0000 0.0000 0.1600 1.0127 0.0107 36.1565 12.2061 2.0028 1.0610	40475.0400 0.0000 0.0000 0.1600 1.0127 0.0107 36.1791 12.1206 2.0041 1.054 40475.0500 0.0000 0.1600 1.0126 0.0108 36.2205 12.1734 2.0062 1.059 40475.0600 0.0000 0.1600 1.0127 0.0107 36.1565 12.2061 2.0028 1.061 Y Per ottenere la Guida, premere F1									
40475.0500 0.0000 0.0000 0.1600 1.0126 0.0108 36.2205 12.1734 2.0062 1.0590 40475.0600 0.0000 0.0000 0.1600 1.0127 0.0107 36.1565 12.2061 2.0028 1.0618	40475.0500 0.0000 0.0000 1.0126 0.0108 36.2205 12.1734 2.0062 1.059 40475.0600 0.0000 0.1600 1.0127 0.0107 36.1565 12.2061 2.0028 1.059 Horizon Image: Construction of the second									
	40475.0600 0.0000 0.0000 0.1600 1.0127 0.0107 36.1565 12.2061 2.0028 1.061									
	Per ottenere la Guida, premere F1									
	Per ottenere la Guida, premere F1			0.0000	0.1600	1.0127	0.0107	36.1565 1	2.2061 2.0028	
Per ottenere la Guida, premere F1 NUM										<u>></u>
			Per ottenere la Guida, premer	e F1						NUM

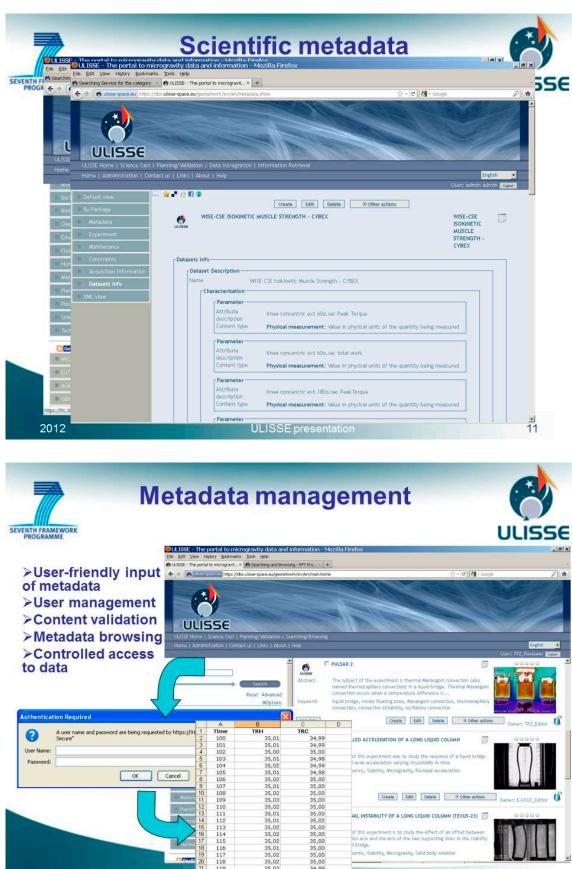
User Name

Password:

2012

OK Cancel





35,02 35,00 0 35,01 35,00 1 35,02 35,00 1 35,02 35,00 1 35,02 35,00 1 35,03 34,99 0 ULISSE presentation

1 bridg

of this experiment was to study the response of a liquid br I axial acceleration varying sinusoidally in time

AL INSTABILITY OF A LONG LIQUID COLUMN (TEXUS-23) operiment is to study the effe

Create Edit Delete G Other actions

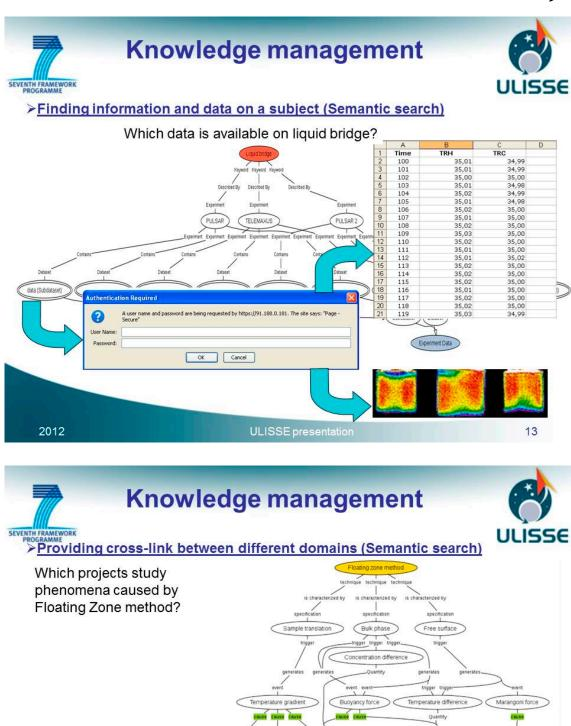
ń

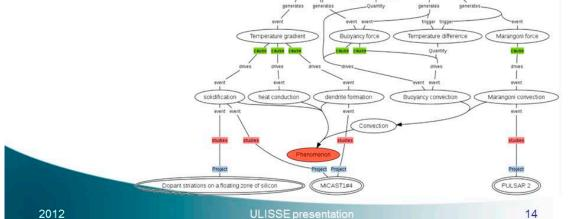
12

urnns, Stability, Microgravity, Residual acceleration

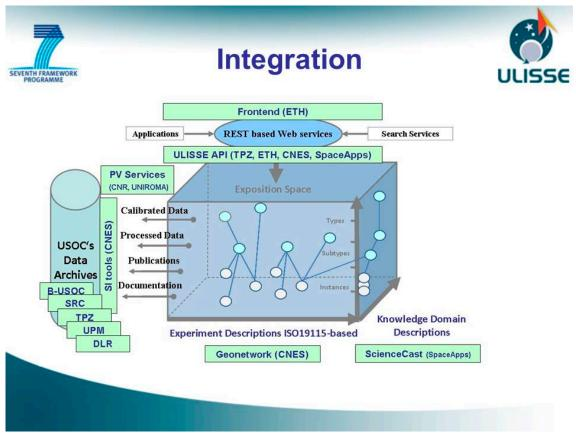
urnns, Stability, Microgravity, Solid body rotation

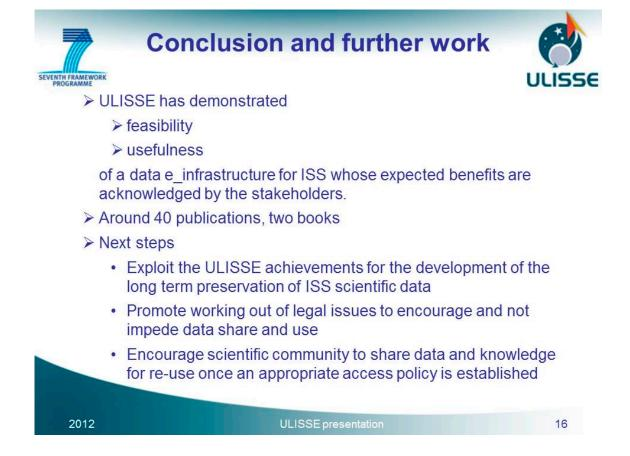




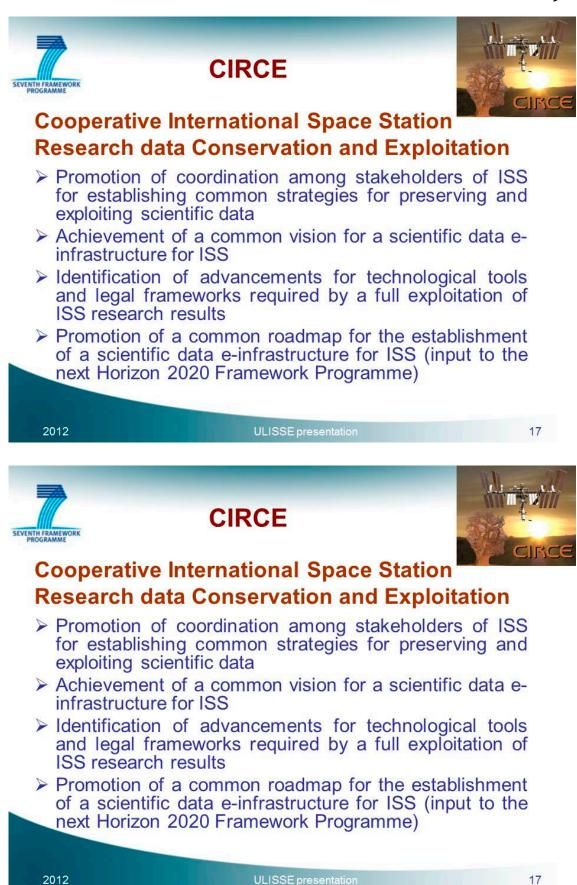














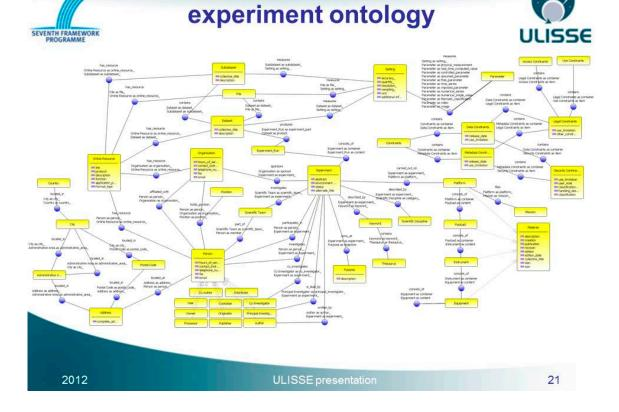


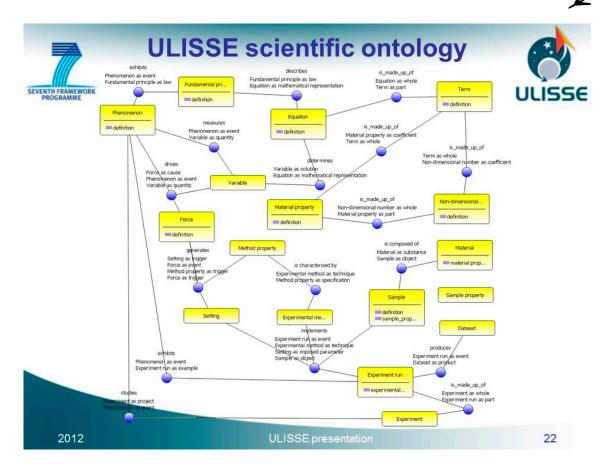
www.ulisse-space.eu

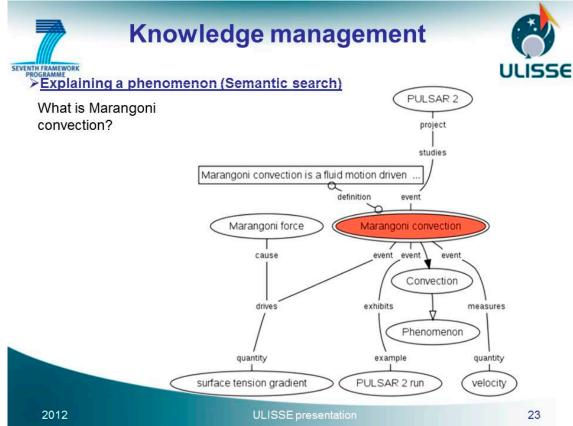






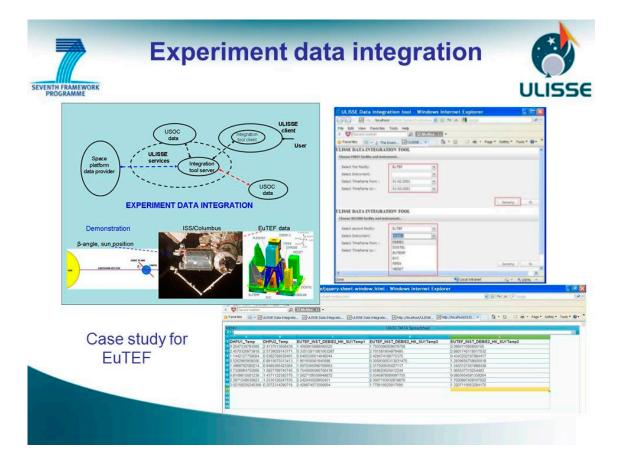








				JUS
GeoNetwork	and the second s		ScienceCAST	Outo fe
		• \$ Instances -	State International Contract	
Service and the service and th	Name	Name ADDING (Default 1)	Topic Occurrence Type	Occurrence *
	Constraints	ALIDebort 2		
	😑 🧱 Experiment Data	# APIS videos (Dataset 1)	Associations	1000
The Template for CADMID Experiment			Astocation	Potes
Parameteristics from Bagital map. Nor represented in castor or sector from	x- D Parameter		Cottanu	Dataset,Experies
Parton Begang Data a minimaly being palanat	Guit-dataset	Controlled acceleration images and data	HE IS A REAL PROPERTY OF	Litube_CuCo
Fails Bernary a provider. Furly that sumfare the resources	8 D Facility	CORONAS POMER SPECTRUM (Detwork		
Description 1 scientific Brand Information			Furnace thermocouple readings (Subdataset SMCAST1#4	
Annue constantes Cappenghi Exchance right to the publication, production, or out-of-the rights for a theory, it constants and an intervention public data to an exchange and a finite to an exchange a	R Material	Duftif temperature data (Dataset 1)		
Instantion fairs Crass reference. Advanced from one dataset to portion Instantion fairs Passages, Experimentary of a state collection comment	a Different	EuTOF Interpretare (bits (Dataset 1)	A10P1_tagres_mages (Subdataset 1.3) Crystalization of (P	eoire d
Langunge Charlene vel VITE: 5 instrumation over VCT Standar Format, Second on 100 ITC (2005)	🛪 💭 Person	Experiment Dataset (Dataset 1)	* newsres	Dataset,Setting
Text company Manaffin	· come	The Principal Delay and the Delay		
Temperal Falset	5		Tana Film	
			And and a second se	
Vice Task Hide				
			STTOOLS	
I GIGIG DO DEST	Mod Valed . Bosenfard .	Getting Started	AGancie O NOS Telefest 101 CAN com. Resalant	
NULSAND	SITOOLS WEB ADMIN			
	COOS STOOLS ADMIN			
Satisful Discuss	Main - Main			
[][Printed.com	Whet Managament Ell Registere	1		
	all there all through			
a produced count	E Pales	Bare Barryton	Local Path Police Dealer Patho	Deeply Accession 1.
#101_1000	Codes	profess had	the Discourse of the poster, targing to Anti-	13
Carls, Tree	# Security Management	diacety ten bracksy	Siellbereins/EvTH_postst_Adv	100
		Construction Constru	Construction Constru	Construction Construction Construction

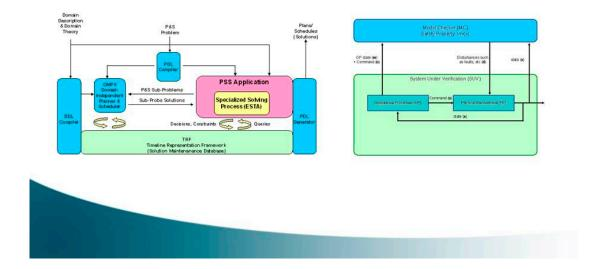


SEVENTH FRAMEWORK





Cases studies using FSL

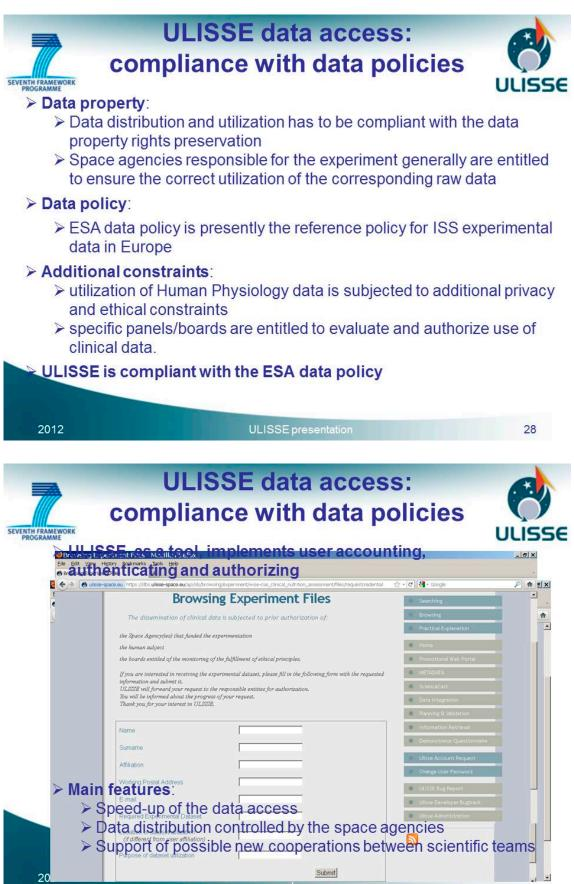






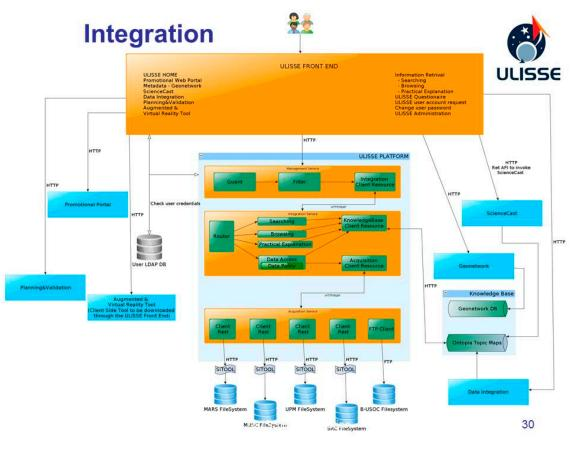






SEVENTH FRAMEWORK





Publications towards the scientific community



> During the 3 years of the project, 4**0 publications** in scientific Journals and Conference Proceeding papers + 2 books edited

	2009	2010	2011		
Numbers of papers	11	14	15		
Books	 L. Carotenuto, D. Beysens, J. Van Loon, M. Zell, Edit "Laboratory Science with Space Data", Springer, (20) "Let's Embrace Space", European Commission DG Enterprise Editor, 340-349 (2011) - Contribution L. Carotenuto, "ULISSE – Usocs knowledge integation a dissemination for space science experimentation" 				

> Real involvement of all partners to participate in this work of publications to promote the project to the scientific community.

